

RECOVERING NORTH SEA FISH Stocks through marine Habitat protection





RECOVERING NORTH SEA FISH Stocks through marine Habitat protection

CREDITS

Citation: Aguilar, R., Blanco, J. 2019. Recovering North Sea Fish Stocks Through Marine Habitat Protection. Oceana, Madrid. 60 pp.

Cover: School of pouting (*Trisopterus luscus*). Holderness, United Kingdom. © OCEANA/ Juan Cuetos

All photos are © OCEANA, unless otherwise stated.

Acknowledgements:

Oceana warmly thanks the crew of *MV Neptune* for their hard work and assistance during both the 2016 and 2017 expeditions.

This project was made possible thanks to the generous support of the Dutch Postcode Lottery.



EXECUTIVE SUMMARY, 4

INTRODUCTION, 6

A CHANGING AND CHANGED ECOSYSTEM, 10

Trawling as a driving force that changes the marine environment, 11

Changes in species composition, 12

Large vs. small, long-lived vs. short-lived, 14

Disappearance of key habitats, 17

Seabed integrity, 18

Impacts on the water column resulting from bottom changes, 18

ESSENTIAL FISH HABITAT: KEY AREAS FOR PROTECTION, 19

Major spawning grounds and nursery areas for commercial species in the North Sea, 20

Distribution of commercial species observations, 27

Case studies, 32

Juvenile cod on rocky bottoms, 32

Edible crab in Norway, 34

Norway lobster, 35

Spatial planning and existing closed areas, 37

Protect biodiversity, enhance resilience and recover productivity, 37

Worm reefs and aggregations, 38 Mollusc reefs, 38 Coral reefs and gorgonian forests, 39 Sponge aggregations, 39 Macroalgal communities, 40 Seagrass meadows, 41 Other key habitats, 41 Artificial reefs as 'oases', 43

CONCLUSIONS, 44


REFERENCES, 47


The North Sea is one of the most heavily impacted water bodies in the world. Centuries of human activities have placed its marine ecosystems under heavy pressure, resulting in extensive and significant changes in ecosystem structure and function. Intensive fishing activity – particularly bottom-trawling – has driven the near disappearance of certain species and habitats, and pushed some commercial stocks to the brink of collapse.

Despite these impacts, the North Sea is still the most productive sea in Europe, with current commercial catches of approximately two million tons per year. Improvements in fisheries control and management in recent years have allowed some stocks to rebuild, but biomass remains far below potential levels. Modelling estimates suggest that, if managed properly, North Sea fish stocks could recover to much higher levels of abundance and provide catches 70% greater than at present.

One clear means of rebuilding both the biodiversity and productivity of the North Sea is through an ecosystem-based approach to fisheries management. Such an approach takes into account not only target species, but also their inter-relationships, and their interactions with the abiotic environment. A critical element of ecosystem-based management is the protection of 'essential fish habitats' (EFHs), those areas that are important for events in the life cycles of commercial species, such as breeding, spawning, nursery, and feeding areas. In the context of benthic ecosystems, the protection of EFH is especially relevant. To date, however, protection of EFH in North Sea waters has been relatively limited, and the identification of areas of EFH has not been a priority for many countries. As a result, knowledge about these key zones is incomplete and patchy for many areas and species.

> Pollack (Pollachius pollachius) in the Norwegian Trench © OCEANA/ Juan Cuetos





Norway haddock (Sebastes viviparus) in Polycarpa pomaria field. Karmøy, Norway. © OCEANA

In 2016 and 2017, Oceana carried out two research expeditions in the North Sea, which aimed to help fill gaps in knowledge about benthic species and habitats in the region. Data were gathered from 25 areas across the North Sea, and included records of more than 13 000 individuals of commercial species and observations of areas of potential importance for them. This report presents those findings, in the context of broader information about the state of North Sea benthic ecosystems, areas of known importance as EFH of exploited species, and specific habitat types that are a priority for protection, because they both serve as EFH and are vital for biodiversity. This information can contribute to the identification of key areas and habitats for conservation and management measures, in support of stronger, ecosystem-based management of the broader North Sea. The North Sea it is not a pristine sea – it is just the opposite. Its waters have been under heavy pressure for centuries due to human activities such as fisheries, marine war activities and confrontations, and coastal development.^{1,2} Other activities, like oil and gas exploitation, coastal modification, sand extraction, dredging, toxic dumping, land run-off, offshore renewable energy development, and maritime traffic have also played important roles.³ In the southern North Sea, pronounced morphological changes due to diking have drastically altered river mouths and estuaries, and also waves and tidal energy, thereby changing sediment processes and modifying the whole ecosystem.⁴ Meanwhile, the impacts of large-scale threats such as climate change are becoming more and more evident each year (see A changing and changed ecosystem).

Therefore, changes in the functionality of the North Sea have been occurring for a long time, and ecosystem services have been modified. Anthropogenic impacts have led to widespread and significant ecosystem changes, including the loss of key habitats and structurally complex seabed features.^{4,5} Once abundant ecosystems such as saltmarshes, seagrass meadows, and oyster reefs have vanished,^{3,6} and many habitats are considered to be threatened and/or declining in the North Sea,⁷ such as coral gardens, mussel beds, seagrass meadows, and worm reefs.

Despite all these impacts, the North Sea remains the most productive sea in Europe, providing roughly two million tons of food each year,⁸ and with a potential sustainable productivity of approximately 3.4 million tons of catches per year.⁸ During the 1970s, catches even reached a peak of four million tons.⁹ Currently, more than 6600 boats from more than ten countries are fishing roughly 100 different stocks of commercial species in the North Sea; of these, the most important fleets are those belonging to the Denmark, France, the Netherlands, Norway, and the UK.⁸

There are more than 200 species of fishes in the North Sea,^{10,11,12} but not all of them are caught commercially. Only ten species (i.e., Ammodytes tobianus, Clupea harengus, Gadus morhua, Melanogrammus aeglefinus, Merlangius merlangus, Pleuronectes platessa, Pollachius virens, Scomber scombrus, Sprattus sprattus, and Trisopterus esmarkii) account for up to 90% of the catches in the North Sea.¹¹ The total biomass of commercial fish species in the North Sea has been estimated at between 10 and 19 million tons.^{8,13,14} In the 1980s-1990s, it was estimated that North Sea fisheries removed roughly 25-40% of the biomass of exploited fish each year;¹⁵ a better current estimate could be closer to 10-20%.

Despite reductions in fishing effort and the improved status of certain North Sea stocks,¹⁶ 37% of fish stocks in the North Sea are still fished unsustainably.¹⁷ According to the European Environment Agency, only 30% of fish stocks in the North Sea meet the criteria for 'Good Environmental Status' (GES) as described in the Marine Strategy Framework Directive (MSFD).¹⁸ The case of North Sea cod is a striking example of poor fisheries management; after a period of apparent recovery from earlier declines, the stock is once again overfished and ICES advised a catch reduction of at least 61% for 2020.¹⁹

The Common Fisheries Policy aims to establish a holistic approach to fisheries management that takes into account the interrelationships among species, and between species and the broader ecosystem.²⁰ This means that the exploitation of commercial species must also take into account what their removal means for other species, both commercial and non-commercial, and for the entire ecosystem, while also considering the impacts of fishing gear on the marine environment.

As was defined in the 1997 Assessment Report of the Intermediate Ministerial Meeting of the North Sea Conference:


"An ecosystem approach involves considering all the physical, chemical and biological variables within an ecosystem. In the management of living resources this means that decisions are based on the best available scientific knowledge of the functions of the ecosystem, including the interdependence of species and the interaction between species (food chains) and the abiotic environment, as well as knowledge of the temporal development of the ecosystem. It could therefore imply a widening of the multispecies approach, currently used in fisheries, to encompass not only fish but also other organisms which directly or indirectly depend on fish or on which fish depend, as well as other significant biotic and abiotic environmental factors."²¹

The 'Ecosystem Approach to Fisheries' (EAF) was later adopted and updated by FAO,²² and has been similarly incorporated as the primary framework for action under the Convention on Biological Diversity.²³ One of the critical elements of such an approach to fisheries management is the identification and protection of key habitats, both for maintaining biodiversity and productivity; doing so will prevent the ecosystem from collapsing,^{24,25} will improve the general GES of the sea, and will maintain ecosystem services, including the provision of food and jobs. It will also increase the resilience of ecosystems in the face of both old and new threats. Even the loss or removal of weak interactions can provoke damaging effects on ecosystem productivity and resilience.²⁶

Many habitats under threat are key for the survival of commercial species. They are used during important events in the life cycle of fishes, molluscs, and crustaceans such as for spawning, feeding, as nurseries, and migratory corridors. Such sites are considered essential fish habitats (EFH)²⁷ and are critical for both improving fisheries management and for marine conservation in general.

Of central importance is the healthy status of the seabed for the development of habitats suitable for the survival of marine species, including commercial ones. One of the key descriptors of GES under the Marine Strategy Framework Directive is the maintenance of sea-floor integrity (Descriptor 6). The target for this descriptor is characterised as being "at a level that ensures that the structure and functions of the ecosystems are safeguarded and benthic ecosystems, in particular, are not adversely affected."²⁸

Ensuring healthy functioning benthic ecosystems in the North Sea depends on knowledge about the habitats, species, and communities that comprise them. Despite the fact that the North Sea is one of the most studied seas on the planet, knowledge regarding its benthic ecosystems is patchy, which represents an obstacle for both fisheries management and conservation. To help fill gaps in knowledge about benthic species and habitats in the North Sea, Oceana carried out two research expeditions in 2016 and 2017. The main objectives of this research were to: gather first-hand information from areas of known or potential ecological importance, but from which benthic biological data were lacking; provide decision-makers with better data about North Sea benthic biodiversity for conservation and management: and to help strengthen the network of marine protected areas in the North Sea. Among the information gathered were data on apparent areas of importance for commercial species. These findings are presented here, in the context of broader information about the state of North Sea benthic ecosystems and areas of known importance for exploited species. Together, this information can help to provide new insights for improving North Sea fisheries and habitat management, as part of an ecosystem-based approach.



School of saithe (*Pollachius virens*) in Newcastle, United Kingdom. © OCEANA/ Carlos Minguell



A CHANGING AND CHANGED ECOSYSTEM

The North Sea has gone through centuries of human impacts and activities that have changed the dynamics of its marine ecosystems. Against this backdrop of significant historical change, more recent global impacts – such as those related to climate change – represent additional and worrying threats for marine ecosystems.

Climate change impacts on the North Sea are extensive, and include changes in water circulation, pH, temperature, and dissolved oxygen, altering the distribution, abundance, and phenology of species and driving changes in their habitats.^{29,30,31} There are worrying signs that primary production in the North Sea may be declining due to climate change, the loss of riverine inputs,³² and a decrease in water clarity.³³

In the North Sea, primary production is also related to external factors like the North Atlantic Oscillation, the English Channel Nutrient Flow, and riverine run-off,³⁴ as well as the flux of organic matter, carbon, and nitrogen from the water surface to the bottom.

Anthropogenic impacts, like those resulting from oil and gas exploitation, wind farms, sand extraction, coastal destruction, and pollution cannot be ignored, as these impacts can be cumulative and work in synergy, producing wider effects.^{35,36,37}

Although climate changes, eutrophication, oil exploration and other human impacts have played significant roles in the disturbance of the North Sea marine ecosystem, fishing activities appear to be the main factor responsible for changes in epibenthic communities during the last century.³⁸ These activities have wide-ranging effects on marine ecosystems. They result in the extraction of large amounts of biomass, altering the interrelations among marine species, and also causing interspecific changes, due to the removal of the largest animals. Other species and sizes are also affected due to the impacts of fishing gears on the seabed, bycatch, and discards. Moreover, the discarding and loss of many tons of fishing gear produces significant quantities of pollution in the sea.^{39,40}

Fishing activities can have substantial impacts on the characteristics of the marine environment, changing its physical, chemical, and biological structure. On the seabed, the impacts of such activities – especially trawling – are a major driver of change, disturbing habitats and modifying the structure of benthic communities,⁴¹ changing nutrient and carbon cycles,⁴² and altering interrelationships in the food chain between predators and prey.^{43,44}

TRAWLING AS A DRIVING FORCE THAT CHANGES THE MARINE ENVIRONMENT

The repeated and cumulative impacts of trawlers fishing over decades in the same areas of seabed are likely to affect most of the North Sea.⁴⁵ For example, one of the most damaging types of trawling, beam trawling, causes dramatic reductions and losses in infaunal and epifaunal biomass, with especially adverse effects on biogenic reefs.46,47,48 Species with slow growth, longer lifespans, and lower recruitment are more vulnerable to benthic disturbance, and therefore may disappear in favour of other species with faster growth, higher reproductive rates. and lower sensitivity to fishing impacts.49



Data collected by ICES on benthic fishing intensity and pressure show the extensive distribution of this impact across the whole North Sea.^{50,51} Less than 7% of the seabed in the North Sea is untrawled, while the estimated area swept by trawlers annually is close to 120% of the entire area of the North Sea.⁵² Some areas are trawled more than 400 times per year.⁵³

Scientific studies have estimated the rate of direct mortality related to fishing activities in various North Sea species. Considering all types of fishing activities, mortality rates can be between 7-45% of all the individuals⁵⁴ for benthic invertebrates in general. In the case of beam trawling specifically, estimated mortality ranges from 10-40% in gastropods, starfish, crustaceans and annelids; 10-50% in sea urchins; and 30-80% in bivalves.⁵⁵

Trawler in the Skagerrak, Norway. © OCEANA/ Juan Cuetos

> CHANGES IN SPECIES COMPOSITION

ntensive fishing activities in the North Sea have led to significant ecosystem changes. Both bottom-up and top-down effects can have long-term impacts,⁵⁶ on the whole ecosystem, altering productivity and species composition.

Such changes in composition have been documented in recent decades in both pelagic and benthic ecosystems.^{12,57,58,59} Changes in pelagic species composition have also led, in turn, to changes in plankton composition, and vice versa.^{56,60,61} Fish species that have been overexploited in the pelagic realm have been replaced by other fishes, but in benthic ecosystems, the niche occupied by demersal fish species has been partially filled by invertebrates. This has led to increases in the populations

of some crustaceans, as well as a shift in some fisheries towards targeting them. However, this displacement of fishing effort has not resulted in fish stock recovery.⁶¹

Changes in species composition also result from the combined effects of fishing activities with other anthropogenic and natural drivers. For example, the reduction in North Sea cod recruitment during the 1980s was attributed to synergistic effects of fishing and climate change. This reduction caused a cascade effect, which had the greatest impacts on the most commercially valuable species (stocks of which were already in poor condition, and with lowered resilience due to overfishing), and promoted non-commercial ones, including gelatinous and opportunistic species.⁶²

Discards also play an important role in the dynamism and distribution of benthic species. Significant levels of mortality are experienced by some target fish species that are caught and discarded by fisheries targeting benthic invertebrates. For example, Frid *et al.*^{63,64} suggest that, on average, 26% of fisheries catches (by weight) are discarded, but that discards can represent as much as 84% of the catch in shrimp/prawn fisheries.



In 1996, Garthe *et al.*⁶⁵ estimated the total amount of fishery discards in the North Sea to be 262 200 onnes of roundfish and 299 300 tonnes of flatfish. Later estimates have placed the total level of discards for the North Sea at between 570 000-950 000 tons per year,^{42,65,66,67} an amount close to around 30-40% of total landings.^{66,68} Discards within North Sea fisheries are estimated to account for 13% of total global discards.⁶⁷

The rate of discards varies among fisheries and species, as well as seasonally, although it is also known that data on discards are not completely reliable due to the limited coverage of observers in fisheries fleets.^{69,70} Pelagic fisheries are typically estimated to have a low discard rate, but due to the high volume of catches the total amount of discards can reach high levels at certain moments. Demersal and benthic fisheries are those with the worst records in general for discard rates in the North Sea.

Figure 1. Dead fish on the North Sea seabed.

For example, roundish trawl fisheries (for cod, haddock, etc.) can discard between 20-50% of catches by weight;^{71,72} brown shrimp fisheries can have a strong impact on other species, discarding up to one billion juvenile fish per year.^{73,74} Within the dab fishery, close to 90% of the fish caught can be discarded.⁶⁶

The rate of discards appears to have been decreasing during recent years, partly as a result of the discard plans adopted under the revised CFP.²⁰ Discards are estimated to be very low in pelagic fisheries, between 7% and 20% for benthic species, and close to 25% for demersal ones.⁸ While these rates are still high, they nevertheless appear to be improving.

The discard plans agreed by the EU for the North Sea include both pelagic and demersal species.^{75,76} They have the aim of progressively eliminating the waste of fisheries resources and introducing a landing obligation for all species that are subject to catch limits. These plans apply to all of the most important fishing gears and North Sea fished species, such as herring, mackerel, horse mackerel, sprat, blue whiting, sole, haddock, whiting, cod, saithe, plaice, Norway pout, greater silver smelt and Norway lobster. These plans also include some "de minimis" exemptions for specific fishing gears and species, and other exemptions allowing for the live release of some species that can have high rates of survivability if returned to the water.

Various studies have analysed how discards and species damaged by trawling gears affect populations of scavengers and change species composition – not only in benthic ecosystems but also other communities, including seabirds.^{77,78,79,80} These studies have shown that the species that benefit most from discards and damaged animals are crustaceans like *Pagurus bernhardus*, *Carcinus maenas*, *Cancer pagurus*, *Liocarcinus depurator*, and various amphipods; echinoderms like *Asterias rubens* and various ophiuroids; molluscs like *Neptunea antiqua* and *Buccinum undatum*; and fishes like *Myxine glutinosa* and some commercial species, like juvenile gadoids, some flatfishes, and others.

Large vs. small, long-lived vs. short-lived

Jennings and Blanchard⁸¹ evaluated the size composition of fishes in the North Sea based on their sizes and weights. The results indicated that the biomass of large fishes in the North Sea (in size categories of 4-16 kg and 16-66 kg) at that time was 97.4% and 99.2% lower, respectively, than if no fishing had occurred. In other words, there were found to be only 0.6-2.6% of large fishes left in this sea.

Other studies of large fishes in the North Atlantic have used different methodologies but reached similar conclusions. Christensen *et al.*,⁸² Myers and Worm⁸³ and Thurstan *et al.*⁸⁴ estimated that the biomass of large predatory fishes had declined by 90-94% since 1900. As noted in the latter study, "this implies an extraordinary decline in the availability of bottom-living fish and a profound reorganization of seabed ecosystems since the nineteenth century industrialization of fishing."⁸⁴

While the biomass of large fishes appears to have increased during recent years, rising from 2% of total biomass in 2001 to up to 12% in 2017,⁸⁵ this percentage is still far below the Ecological quality Objective (EcoQO) established by OSPAR.⁸⁶ Moreover, it remains extremely impoverished in comparison with biomass levels as they would once have been, in the North Sea's original, unfished state.

Various studies have shown shifts that have been produced in the benthos, from species with long lifespans and low levels of productivity to others with shorter lifespans and higher rates of reproduction, as a result of the impacts of trawling and other human activities.^{21,87,88} The disturbance to the seabed and the increased abundance of dead and damaged organisms has benefited opportunistic species, like scavengers.^{89,90,91,92}

The high intensity of fisheries has led to the removal of large individuals in the entire North Sea, sometimes promoting the expansion of smaller ones.⁹³ Such effects are particularly striking among chondricthyans; large skates, rays, and sharks have almost disappeared from the North Sea. The Greater North Sea and Celtic Sea region is considered to host 75% of the North Atlantic population of common skate (*Dipturus batis*).⁹⁴ However, this species, which is Red Listed globally as Critically Endangered, has nearly vanished from vast parts of its range.⁹⁵ Catches of *D. batis* in North Sea fisheries have fallen from nearly 40% in some skate fisheries to zero within one century.⁹⁴




Figure 2: (a) Chimaera monstrosa, (b) Rajella fyllae, (c) Etmopterus spinax and (d) Galeus melastomus, four of the few chondrichthyan species that are still abundant in certain areas in the North Sea. In addition to impacts on chondrichthyans, some bony fishes and invertebrates have severely declined or even disappeared in different areas of the North Sea due to fisheries by-catch.⁹⁶ This trend seems to have accelerated since the introduction of beam trawling in 1960s.

Recent ICES evaluations of the state of the North Sea ecoregion stated that "fishing has reduced the number of large fish in the North Sea ecosystem (mostly cod *Gadus morhua*, saithe *Pollachius virens*, ling *Molva molva*, sturgeon *Acipenser sturio*, and some elasmobranchs). In historical times, the large whale populations of the North Sea were depleted or extirpated by hunting. Whilst the impact of these removals on the ecosystem functioning is not clearly understood, it should be assumed that the North Sea ecosystem is currently in a perturbed state. Several of these elasmobranch species are now considered threatened or endangered by OSPAR and IUCN and are still caught as bycatch in fisheries."³

The impacts of changes and pressures in the North Sea have not been limited to larger fishes. In the last 40 years, forage fish have been reduced in length (by 5%), weight (by 13%) and recruitment (by 28%). These reductions could be related to changes in ocean circulation due to climate change and the changes in plankton production.⁹⁷ In many cases, however, fishing impacts and climate change have had synergistic effects on North Sea ecosystems, including benthic ecology,⁹⁸ contributing to the extirpation of some fragile species and vulnerable habitats.

Fishes have not been the only species affected by these general shifts in community composition, from larger to smaller organisms. Molluscs and crustaceans, for example, are other good examples of the changes that the North Sea ecosystem has experienced. The ocean quahog (Arctica islandica) population in the North Sea has suffered large declines since the beginning of the twentieth century.^{99,100,101} This species is especially vulnerable to beam trawling, which causes shell damage and direct mortality;^{102,103} the rate of mortality of individuals caught in this gear type has been estimated at 74-90%.¹⁰⁴ This is especially worrying for a species with a long lifespan, with individuals growing to ages estimated at up to 500 years.^{105,106} In the case of crustaceans, observed changes in species composition include examples such as short-lived species (such as hermit crabs) being favoured over larger and longer-lived species (such as European lobster),¹⁰⁷ thereby also hindering their recovery.



DISAPPEARANCE OF KEY HABITATS

> **B**iogenic reefs and seagrass meadows were once common and important habitats in the North Sea but have now almost completely disappeared.⁶ For example, since the seventeenth century, banks formed by European flat oyster (*Ostrea edulis*) have declined due to overfishing and the use of increasingly damaging fishing techniques, together with climatic episodes and increased damage by boring sponges.¹⁰⁸ By the first half of the twentieth century, these oyster beds were almost completely extirpated and no economically viable fishery could develop.¹⁰⁹

> Similarly, horse mussel (*Modiolus modiolus*) — another reef-forming species — has also declined in the North Sea.¹¹⁰ There remain only very few and isolated spots where horse mussel beds occur.¹¹¹

The reduction of biogenic reefs has led to associated changes in benthic species composition. For example, shellfish communities in Helgoland shifted from oyster grounds to beds dominated by small clams such as *Nucula nucleus*.¹¹²

Fishing impacts extend far beyond species-specific impacts,^{113,114,115} inducing changes that include altered sediment composition, biogeochemistry, and functionality of species and habitats. Some physical impacts include alterations in chemical flux rates, modifications in microbial activity, resuspension of sediments and pollutants, changes in granulometry and nutrient supplies, and modifications to the absorption and cycles of nitrogen/ammonia and silicate.^{113,114,115,116,117,118,119,120,121}

Some of these impacts can lead to functional extinctions,¹¹⁵ threatening the biodiversity and resilience of the entire ecosystem. For example, resuspension of sediments by trawling and dredging, and changes in granulometry due to the resuspension and the erosion created by the continuous passes of trawling gear on the seabed, can lead to drastic changes in benthic fauna, particularly through the smothering of suspension feeders.^{122,123,124}

There are many important connections between the water column and the seabed, also known as pelagic-benthic coupling, in which physio-chemical and biological processes in one influence the other.^{125,126} In relation to this coupling, changes in benthic communities can also influence life in the water column. For example, an increase in the abundance of benthic echinoderm larvae may influence the availability of phytoplankton via competition with zooplankton.¹²⁷ Similarly, a decline in filter-feeding species, like sponges, clams, and oysters, can affect water turbidity¹²⁸ and reduce the penetration of light; diminished light, in turn, reduces the growth and extent of algae and plants on the sea bottom, and promotes eutrophication processes.

IMPACTS ON THE WATER COLUMN RESULTING FROM BOTTOM CHANGES

School of pouting (*Trisopterus luscus*) in Borkum Stones, the Netherlands. © OCEANA/ Carlos Minguell





ESSENTIAL FISH HABITAT: KEY AREAS FOR PROTECTION

n addition to directly reducing the impacts of human activities on North Sea ecosystems, there is one key ecosystem-level tool that will help to recover and restore their abundance and functionality: increasing the coverage of marine protected areas (MPAs). According to the OSPAR definition, MPAs are recognised as areas "for which protective, conservation, restorative or precautionary measures have been instituted for the purpose of protecting and conserving species, habitats, ecosystems or ecological processes of the marine environment".¹²⁹

Among the many types of MPAs, one type of protection that has been relatively underutilised is the designation of sites that specifically protect areas of essential fish habitat (EFH). EFHs are those areas that are critical for the life cycles of commercially exploited fishes, crustaceans, molluscs and others. Examples of EFH include spawning grounds, mating sites, feeding or foraging grounds, nursery grounds, and migratory corridors. Such areas may require special protection to improve stock status and long-term sustainability.¹³⁰

In many cases, EFH may coincide with sensitive habitats or vulnerable marine ecosystems (VMEs). Although the term VME is typically used for deep-sea ecosystems, habitats and communities,¹³¹ such features can also be found in shallower waters, especially in places where oceanographic conditions (e.g., cold waters and turbidity or lack of light) can resemble those in deep waters. Therefore, the establishment of protected areas for rebuilding fisheries stocks can, in some cases, also benefit the protection of vulnerable and sensitive habitats.

In the North Sea, some areas have been temporarily or permanently protected, with the aim of recovering fish stocks (see *Spatial planning and existing closed areas*). In general, however, protection of EFH in North Sea waters is relatively limited.

Various countries worldwide (e.g., Australia, Canada, and the US,), the EU, and international conventions (e.g., GFCM, NEAFC) have legislation for declaring protected areas in locations where EFH are identified. In some regions, such as the Baltic Sea, workshops have been held with the specific aim of developing strategies for protecting these key zones.¹³²

Under the 2013 Common Fisheries Policy, the European Union established the term 'fish stock recovery areas' (FSRAs) to describe biologically sensitive areas, including spawning grounds and apparent nursery areas, and includes their protection among the set of tools for improving fisheries management and Major spawning grounds and nursery areas for commercial species in the North Sea



Lemon sole (*Microstomus kitt*) in the Norwegian Trench. © OCEANA/ Carlos Minguell

conservation. ²¹ Member States are meant to identify suitable areas of FSRA that can form part of a coherent network, with the aim of covering between 10-20% of EU waters under FSRAs to improve the status of the commercial stocks and increase the productivity of fisheries.¹³³

Unfortunately, European countries have paid little attention to EFH or FSRAs¹³⁴ despite information on spawning grounds and nursery areas having been collected for decades. While there are still gaps in information about the role that different habitats play as EFH and about the exact location of some of these areas — especially nursery areas — the information available is already more than sufficient to use as the basis for starting to take decisions.

Unfortunately, and despite the fundamental importance of EFH for fisheries activities and management, identifying the location of EFHs has not been a priority for many countries. As a result, knowledge about these key areas is neither comprehensive nor equally distributed among regions and species. In the North Sea, only a few countries have provided partial information on nursery and spawning areas, and it is believed that the maps available underestimate nursery habitats, while confidence levels regarding spawning and feeding grounds are low.¹³⁵

Long-term studies on the biology and catches of commercial species in the North Sea can provide good indications as to where some EFHs are located. Some of the most important studies of EFH in the North Sea have focused on two important phases of the life cycle: reproduction (spawning grounds) and juvenile aggregations (nursery areas). This approach has allowed for the identification of specific areas of importance. Tables 1-2 and Figures 4-7, below, provide examples of documented spawning and nursery areas, respectively, for key North Sea species of commercial importance.

Table 1. Documented spawning grounds of North Sea commercial species.

Anglerfish (Lophius piscatorius)	There are no data on spawning grounds in the North Sea, ^{136,140} although old records of show anglerfish eggs in the northwestern North Sea ¹³⁷ It has been suggested that the northern North Sea and Norwegian Trench could be plausible spawning grounds for the species. ^{138,141}
Cod (Gadus morhua)	Cod spawns in similar areas to dab, including western Denmark, the Netherlands (Oyster Grounds), the UK (Flamborough Head-Holderness and the Moray Firth), north of Dogger Bank and in offshore waters close to the Norwegian Trench. ^{143,148}
Dab (Limanda limanda)	The most important spawning areas are in the southeastern North Sea, between the Netherlands and Denmark, with some sites around the Dogger Bank and in UK waters (off Flamborough Head). ¹⁴⁸
Haddock (Melanogrammus aeglefinus)	Spawning grounds of haddock are widely distributed: from Dogger bank to Newcastle and the Firth of Forth, Devils Hole/Long Forties, around Shetland and Orkney to the transboundary area with Norway, and the Danish Great and Lesser Fisher Banks. ¹³⁹
Hake (Merluccius merluccius)	The species is not known to spawn in the North Sea. ^{140,141}
Herring (Clupea harengus)	Herring eggs have been documented from around Orkney, to the north and south of the Firth of Forth, north of Flamborough Head, around Newcastle, Dogger Bank, and from the English Channel to Brown Bank. ¹⁴⁰
Horse mackerel (Trachurus trachurus)	This species mainly spawns in the English Channel. ^{140,141}
Ling (Molva molva)	Most spawning grounds for ling lie outside the North Sea. There are a few documented spawning sites between Devil's Hole and the border with Norway, and in the English Channel. ^{140,141}
Mackerel (Scomber scombrus)	This species primarily spawns outside the North Sea. There are some spawning grounds in the English Channel, which sometimes extend into the southern and eastern North Sea. ^{140,141,146}
Plaice (Pleuronectes platessa)	The species spawns in shallow waters. The main spawning areas are found in the southern North Sea (e.g., Oyster Grounds and around Dogger Bank), and in UK coastal waters, like Scottish bays, the Moray Firth, and Flamborough Head in the north of England. ^{141,142,143}
Sandeel (Ammodytidae)	This group of fishes spawns in the north of Scotland, the Firth of Forth and Moray Firth, Flamborough-Holderness, Dogger Bank, the English Channel to Brown Bank, Norfolk Banks, and in the Great and Lesser Fisher Banks. ^{140,141,144,145}
Sole (Solea solea)	Sole spawns in the area between the English Channel and the southern part of the North Sea till the Dogger Bank, ^{140,145,146,147} and potentially in the Danish Fisher Banks. ¹⁴¹
Whiting (Merlangius merlangus)	It reproduces in deeper waters, mainly from the north of England to south of Shetland. Spawning grounds are also found in Cleaver Bank, North Dogger Bank, close to the English Channel to the Norfolk Banks, and off of Belgium and the Netherlands. ^{143,148}
Other demersal species	The most suitable areas for other demersal species to spawn are in the north of Dogger Bank, Cleaver Bank, the Firth of Forth, and off of Vesterhavet and Holderness. ¹⁴⁸

Table 2. Documented nursery areas of commercial species in the North Sea.

Anglerfish (Lophius piscatorius)	Some nursery areas have been documented in northern Scotland. ^{136,140}
Blue whiting (Micromesistius poutassou)	Although there are some nursery areas in the northern North Sea (from around Shetland to Norway Bank), ¹⁴⁰ juveniles mainly aggregate outside the North Sea. ¹⁴⁹
Cod (Gadus morhua)	Juveniles aggregate in Moray Firth, the Firth of Forth, the area from Holderness to Newcastle, and from northwest Dogger Bank to the Great and Lesser Fisher banks. ^{140,146}
Hake (Merluccius merluccius)	Nursery areas for hake are widely distributed (with the highest density of juveniles in the Moray Firth). ¹⁴⁰
Herring (Clupea harengus)	Juvenile aggregations have been reported from the Firth of Forth, Moray Firth, and waters from the eastern Dogger Bank to the Fisher Banks. ^{140,145}
Horse mackerel (Trachurus trachurus)	Nurseries of horse mackerel are widely distributed in the North Sea. $^{\rm 140,141,150}$
Ling (Molva molva)	Juveniles of this species are found in the Firth of Forth, Moray Firth and south of Shetland. $^{\rm 140}$
Mackerel (Scomber scombrus)	The main nursery areas for mackerel are outside the North Sea, to the north of Ireland and Scotland. ¹⁴⁰ Juveniles have also been documented across the northwestern part of the North Sea, extending to waters of the Netherlands (e.g., Oyster Grounds) and western Denmark (e.g., the Great and Lesser Fisher Banks).
Plaice (Pleuronectes platessa)	Juvenile plaice are found in the southern coastal areas of the North Sea, from Newcastle to the Netherlands, ^{140,151,152} with additional locations in coastal Scottish waters. ^{140,153}
Sandeel (Ammodytidae)	Nursery areas for these species are similar to their spawning grounds.
Sole (Solea solea)	The North Sea nursery area of this flatfish lies in the area from the English Channel to the southern North Sea and Dogger Bank. ^{140,147}
Whiting (Merlangius merlangus)	Nursery areas have been found in Moray Firth, the Firth of Forth, waters north of Flamborough and Dogger Bank. ¹⁴⁰

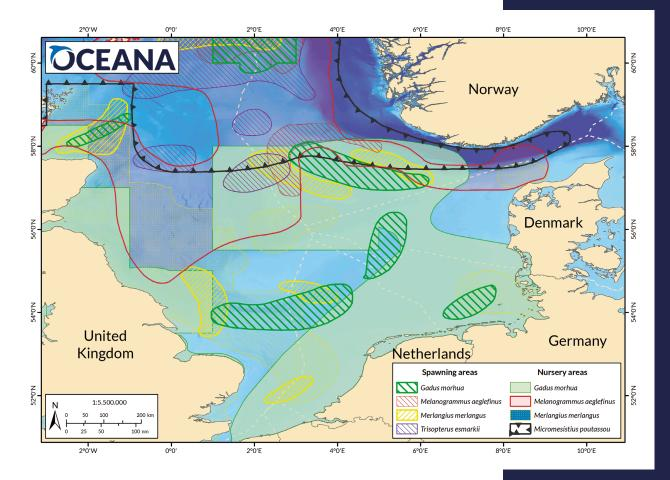


Figure 4. Key known spawning and nursery areas for gadoids in the North Sea.^{140,141,154,155,156,157}



Haddock (Melanogrammus aeglefinus) in the Norwegian Trench © OCEANA



Figure 5. Key known spawning and nursery areas for flatfishes in the North Sea.^{140,141,154,155,156,157}

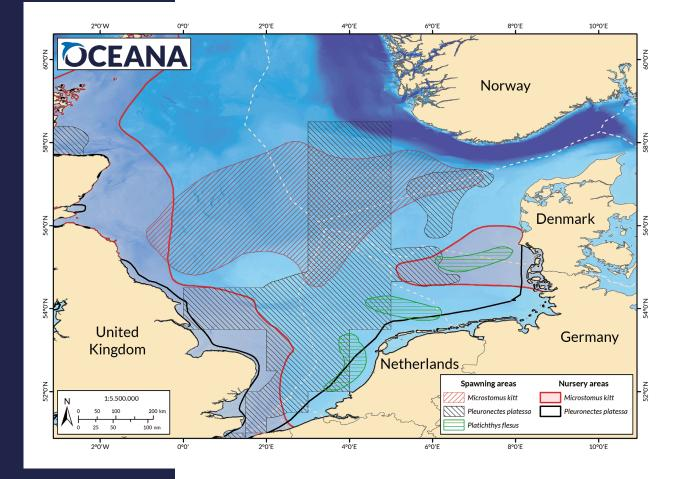
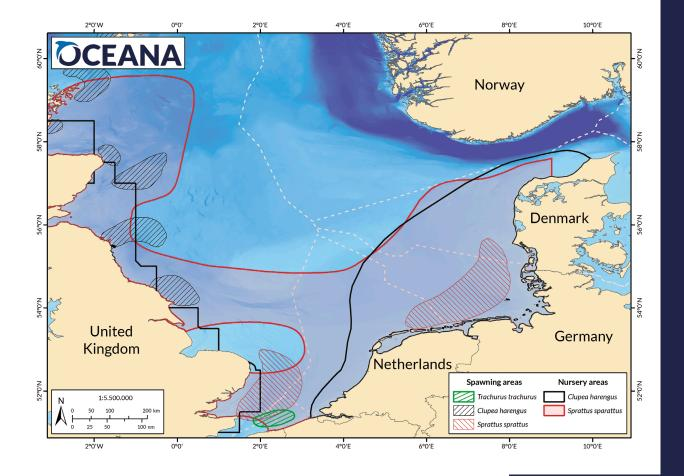




Figure 6. Key known spawning and nursery areas for small pelagic fishes in the North Sea.^{140,141,154,155,156,157}



26

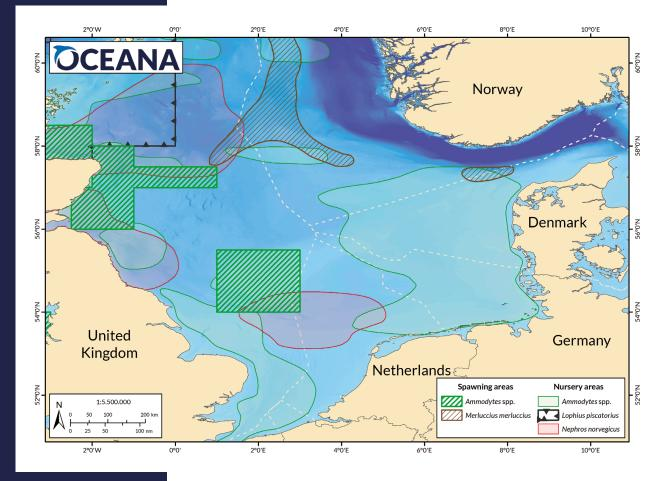


Figure 7. Key known spawning and nursery areas for other demersal species in the North Sea.^{140,141,154,155,156,157}

Distribution of commercial species observations Oceana has compiled the available spatial data on spawning and nursery grounds of commercial species in the North Sea. An interactive map of these areas can be viewed at: http://arcg. is/OO8qSK

During 2016 and 2017, Oceana carried out two eight-week research expeditions in the North Sea. The main objective was to collect data about seafloor habitats and species in areas of potential ecological importance, in the interest of strengthening the network of MPAs in the North Sea. Surveys were carried out in the waters of five European countries: Denmark, Germany, the Netherlands, Norway, and the United Kingdom, using visual methods (i.e., filming with a remotely operated vehicle (ROV) and by a team of professional SCUBA divers) and infaunal grab sampling. In total, Oceana surveyed 25 areas covering approximately 111 000 km² (see below). The ROV completed over 100 km of seabed surveys and filmed an area of close to 190 000 m². Data collected included information about the distributions of commercial species, including eggs and juveniles. Both expeditions were carried out in summer (between July-August 2016 and 2017) and, therefore did not coincide with the peak abundance of juveniles for various species.^{140,141} Nevertheless, the data collected provide information about the presence, habitat preferences and behaviour of commercial species, which can help to increase our knowledge about their biology.

Although the information collected is not enough by itself to allow for the identification of EFHs, the direct observation of those individuals and species can allow us to identify patterns that are important for their presence.

In total, more than 13000 commercial individuals were recorded. The highest number and diversity of commercial species observed was in Norway, accounting for 23% of all sightings (Figure 8). Other important areas were Cleaver Bank, Brown Bank, the area between Jutland Bank and Lesser Fisher Bank, the deep Danish waters of the Skagerrak, Devil's Hole, Holderness, and Aberdeenshire.

Most of the commercial species documented are managed with Total Allowable Catches (TACs) in the European Union, as shown in Figure 9.

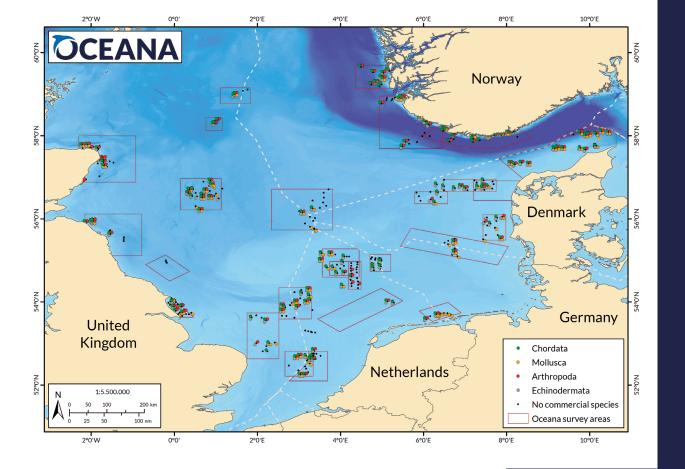


Figure 8. Distribution of observations of commercial species during the 2016 and 2017 Oceana North Sea expeditions.^{155,156,157}




Figure 9. Distribution of observations of those commercial species managed under TACs, during the 2016 and 2017 Oceana North Sea expeditions.^{155,156,157}

Juveniles of commercial species were mainly concentrated in the Skagerrak and the northern North Sea, with the highest abundance by far in Norway (76%), followed by the deep Danish waters of the Skagerrak, Devil's Hole, Jutland Bank, Lesser Fisher Bank, Holderness and Aberdeenshire (Figure 10).

Juveniles of gadoids such as cod, haddock or whiting were especially abundant in the south of Norway and to the north of Denmark, although they were also found in Scotland and Holderness, with isolated sightings in the Netherlands. Juvenile flatfishes, such as dab, American plaice and lemon sole were common in Scottish offshore waters, like Braemar Pockmarks, Scanner Pockmark, and Devil's Hole.



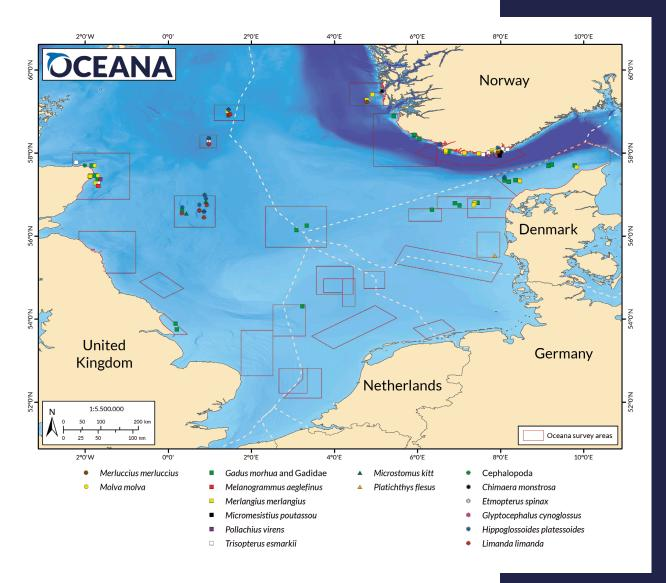


Figure 10. Distribution of juvenile fishes recorded during the 2016 and 2017 Oceana North Sea expeditions.^{155,156,157} It is interesting to note that most sightings of juveniles were in areas with rocky or coarse sediment bottoms, with the exception of Devil's Hole (Figure 11). This was the case for cod in particular, as is described below.

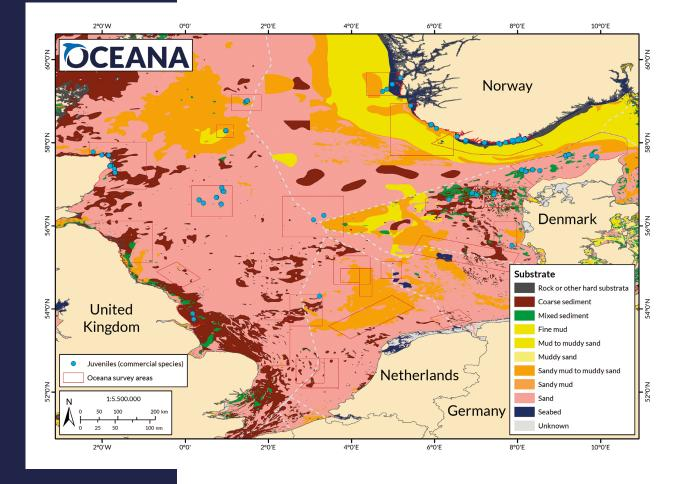




Figure 11. Records of juvenile commercial species from the 2016 and 2017 Oceana North Sea expeditions, in relation to seabed substrate.^{155,156,157}

Edible crab (*Cancer pagurus*) on a fish pot in the Norwegian Trench. © OCEANA/ Juan Cuetos Small gadoids, mainly cod, were found in rocky and mixed sediment bottoms. These juveniles find shelter and food among rocks and stones that normally coincide with coastal areas and frontal areas where copepods, cladocerans and mysidaceans are abundant.^{158,159,160}

This behaviour has also been observed in relation to artificial hard substrata like offshore wind farms,¹⁶¹ which may be related to food availability as well as serving as shelter against currents and predators.

Juvenile cod appear to attain higher densities, survival, and growth rates in more structured habitats, like reefs and seagrass meadows of *Zostera marina*,¹⁶² which is considered a nursery habitat for this species.¹⁶³ Unfortunately, since 1930 the distribution of this aquatic plant has declined by 90% in the North Atlantic¹⁶⁴ and its coverage is continuing to decrease.¹⁶⁵ Eelgrasses have declined across all the North Sea and they are considered threatened.¹⁶⁶

In Atlantic offshore areas with no rocky structures, gravel habitats support higher densities of juveniles than do soft bottoms.^{167,168} More complex areas with the densest epifauna on cobbles have been found to serve much better as refuges for juvenile cod, reducing mortality by predation.¹⁶⁹

During Oceana's surveys in 2016 and 2017, juvenile cod were mainly recorded among rocks, cobbles and mixed sediments, like in the coastal zone of Norway and Holderness, and the offshore reefs of Denmark (Figure 12). The only exceptions were in Devil's Hole and the transboundary area at the centre of the North Sea. Juvenile gadoids were also recorded in these offshore areas, despite the fact that there were almost no rocks or coarse sediments present (Figure 13). Juvenile cod on rocky bottoms




Figure 12. Juvenile cod (*G. morhua*) among cobbles in Norway and Scotland.



Figure 13. Juvenile cod (*G. morhua*) on muddy bottom in the transboundary area in the centre of the North Sea.

The seabed in the North Sea is predominantly composed of sandy and muddy bottoms,^{155,170,171,172} while rocky bottoms and coarse sediments are scarce and only located in a few places. Due to the lack of these hard substrata and coarse sediments, and the disappearance of other key habitats, like reefs and seagrass meadows in the North Sea, there must be a special plan for the protection of the remaining habitats with rocks, reefs and coarse sediments. Such habitats appear to be important not only for biodiversity in general, but also specifically for juvenile gadoids.

The mating and spawning seasons are the two most vulnerable periods for edible crab (*Cancer pagurus*), because they aggregate in large numbers.

The mating behaviour of *C. pagurus* has been studied for many years. Males usually attend females prior to moulting their shells,¹⁷³ which is the time when copulation can occur. During spring and summer, they aggregate for mating¹⁷⁴ which makes them more susceptible to capture.

Males and females stay close to shore for feeding and mating, but the berried females migrate to offshore areas for spawning,¹⁷⁵ normally in fall-winter.¹⁷⁶ This represents another risky moment for the species, because aggregations of egg-carrying females are also more vulnerable to overfishing.¹⁷⁷

To avoid overfishing of edible crab, scientists have proposed management measures that include closed seasons in different parts of the Atlantic, minimum landing sizes by gender, and a prohibition on catching moulting females.^{178,179}

Edible crab in Norway

Figure 14. Edible crab (C. *pagurus*) aggregation in southern Norway.



Edible crabs appear to exhibit gender-specific habitat preferences, with males on rocky bottoms and females in sandy beds, as well as age-dependent preferences. For example, juvenile edible crabs are mostly found in the intertidal zone.^{177,180}

In most of the areas surveyed by Oceana in the North Sea, edible crabs were hidden under rocks and appeared to avoid being too openly exposed. However, in nearshore rocky bottom areas in Norway, large aggregations of edible crabs were observed on top of rocks. Such aggregations could relate to mating behaviour, in which males compete and fight for females.¹⁷⁷

During the mating season, both males and females meet in rocky areas, and they are especially vulnerable to fishing. Such coarse bottoms seem to play an important role for edible crab, similar to the case described above for cod juveniles. As such, these areas merit special consideration for protection, as a tool to support fisheries conservation and management of the species.

Edible crab in the EU is not subject to catch limits, nor is there a management plan for the species, despite the EU requirement under the CFP that all commercial stocks must be managed to ensure their long-term sustainability. The UK evaluation of the status of this stock concluded that the exploitation rate in the southern North Sea is high, and that fishing levels in the Central North Sea are above levels that could support the maximum sustainable yield. In both cases, spawning stock biomass is lower than recommended.¹⁸¹

The distribution of Norway lobster (*Nephrops norvegicus*) is known to be constrained to specific muddy areas where the granulometry and level of compact mud is suitable for individuals to create their burrows.¹⁸²

There is still a lack of information on the pelagic dispersal and settlement of Norway lobster larvae and on the biology of juveniles. Due to predation, advection and turbulent diffusion, not all of the larvae manage to settle in suitable areas (muddy beds). Even if they do reach these habitats, levels of larval and juvenile mortality can be high.¹⁸²

Those juveniles that do survive to attach their burrows to those of adults, forming some complex underground structures.¹⁸³ Juveniles may be less vulnerable to fishing catches than adults, due to lower activity outside the burrow.^{184,185}

EFH for larval and juvenile lobsters are the same that those for adults. Therefore, the protection of Norway lobster EFH implies a potential conflict, in that the EFH overlaps

NORWAY LOBSTER

with Norway lobster fishing grounds. It is also important to understand that for this species, maintaining the integrity of the seabed is the best strategy for protecting juvenile EFH.

During the 2016 Oceana North Sea expedition, in one location in the Dutch waters of the Oyster Grounds, close to 50% of the sightings of *N. norvegicus* were of juveniles. This observation could indicate that while previous studies have pointed out that juveniles live together with adults, the density of juveniles may be higher in some patches, or in specific areas within patches.



Although the status of several stocks of *N. norvegicus* in the North Sea are above MSY, according to ICES,¹⁸⁶ the status of this southern stock is unknown, and reference points have not been defined. Data on discards are only partially available for the last three years, and represent, on average, more than one-third of the total catches. Since 2015, catches of Norway lobster in the southern North Sea have been 130% higher than those recommended by scientists.

Catches of Norway lobster must clearly be reduced to those levels recommended by ICES and technical measures should be approved to reduce the bycatch of juveniles. A more detailed study of the stage-specific habitat preferences of this species would contribute to improving its management, by identifying the most vulnerable areas and informing management measures to protect juveniles from habitat damage and bycatch.

Figure 15. Juvenile Norway lobster (*N. norvegicus*) in Oyster Grounds, the Netherlands.

Various areas of the North Sea have already been fully or partially closed to some fisheries, in order to protect nursery areas, avoid high rates of bycatch, protect 'forage fish', avoid catches of specific species, or achieve a balance between industrial and coastal fishing fleets.^{187,188} In addition, there are many other local-scale zones that are closed seasonally. Many of these closures can be considered as FSRAs, so long as adequate management measures are in place and enforced.

Some of the most important such closures are listed in Table 3.

Table 3. Main spatial closures for fisheries in the North Sea.

Fisheries closure	Reasons
Sandeel fisheries in Scotland	Closed for recovering stocks of sandeel (Ammodytidae) from severe declines, which in turn affect all those organisms that feed on these species (such as seabirds, cod, etc.).
Sprat fisheries off eastern Scotland	To protect juvenile herring that are often caught as bycatch.
Sprat and herring fisheries off Jutland	To protect juvenile herring and to improve herring fisheries management.
Norway pout, to the northeast of Scotland	To protect other roundfishes that are normally caught as bycatch.
Shetland Box	To protect stocks that are important for local fisheries and to reduce the number of large demersal fishing vessels.
Plaice Box	In coastal waters of Denmark, Germany, and the Netherlands, to reduce discards of undersized <i>Pleuronectes platessa</i> by large vessels.

There are many other seasonal closures or areas where specific fishing gears are not allowed, which can also be considered as management tools to improve fisheries and protect EFH.

PROTECT BIODIVERSITY, ENHANCE RESILIENCE AND RECOVER PRODUCTIVITY

> **E**^{FH} can occur in areas where oceanographic processes, fronts, primary productivity, sediment granulometry or other physio-chemical parameters provide suitable and appropriate conditions for the development of larvae and juveniles. In some cases, these areas do not comprise visible structures, but in many others, they coincide with habitats that are not only vital for commercial species, but for biodiversity in general.

In the North Sea, an array of habitats that are threatened, in decline, or that play a vital ecological role, can also represent EFH.^{189,190} and should therefore be prioritised for protection. Examples of such habitat types are described below and shown in Figure 17.

Some of the most important worm aggregations in the North Sea are those formed by the colonial polychaete worms *Sabellaria* spp. Reefs formed by ross worm (*S. spinulosa*) are included in the list of Threatened and/or Declining Species and Habitats of OSPAR,⁷ but their protection is still is far from being effective.

One of the main reasons underlying this weak protection is that there are still areas where worm aggregations are yet to be discovered, as highlighted by Oceana's discovery of a *S. spinulosa* reef in the Dutch waters of Brown Bank during its 2017 North Sea expedition.¹⁹¹ At the same time, governments tend only to protect worm reefs if they cover a wide area and have a high density. This political behaviour ignores the fact that the patchy distribution of reefs is due to the same threats that have led to the inclusion of these bioconstructions in the OSPAR List. Protecting only the densest and most extensive reefs does not permit more damaged reefs to recover by eliminating the threats that have destroyed them.

Sabellaria reefs serve as a feeding ground for commercial juvenile flatfishes like Dover sole, dab and plaice,¹⁹² as well as for shore crab (*Carcinus maenas*),¹⁹³ common starfish (*Asterias rubens*) and pink shrimp (*Pandalus montagui*). The loss of *Sabellaria* reefs could help to drive further changes in the surrounding substratum, adversely affecting herring spawning grounds.¹⁹⁴

Other important habitats are those formed by sand mason worm (*Lanice conchilega*) and other tube annelids like *Polydora ciliata*. It has been argued that sand mason aggregations must also be considered as reefs, due to their ecological role in the benthic ecosystem.¹⁹⁵

Unfortunately, both oyster reefs and horse mussel beds have nearly disappeared from the North Sea.^{111,196} During Oceana's surveys, various individuals of these species were observed, but only in isolation or in small groups.

Flat oyster (*Ostrea edulis*) was found in the areas of Oyster Grounds, Brown Bank, Cleaver Bank, and Norfolk Banks, while horse mussel (*Modiolus modiolus*) was found in nine of the 25 areas surveyed, including Northern Denmark/

WORM REEFS AND AGGREGATIONS

Mollusc reefs

Skagerrak, Jutland Bank, the transboundary area in the middle of the North Sea, around the Tess Estuary, Holderness, Aberdeenshire, close to the Firth of Forth, and Brown Bank. In addition to some locations between the Shetland and Moray Firth, the waters around Holderness are one of the sites in the North Sea where horse mussels have been found more recently.¹⁹⁶

Horse mussel beds are considered important for commercial species like whelk (*Buccinum undatum*), queen scallop (*Aequipecten opercularis*), and Atlantic spider crab (*Maja brachydactyla*).^{197,198} Oyster reefs, and even their remains, can be used as nursery habitats by other mollusc species, like mussels or cuttlefish.^{190,199}

Coral gardens are another habitat included in the OSPAR List that also represent important spawning and nursery areas, for species like *Phycis blennoides*, *Gadus morhua*, *Melanogrammus aeglefinus*, *Lophius piscatorius*, *Sebastes* spp., and *Microstomus kitt*.^{200,201,202}

During Oceana's North Sea expeditions, several areas were found with coral gardens formed by gorgonians like *Paramuricea placomus, Swiftia dubia*, and *S. osea*, all of which were documented from rocky bottoms in Norwegian waters. On muddy bottoms, bamboo corals (*Isidella lofotensis*) and sea pens (i.e., *Funiculina quadrangularis, Kophobelemnon stelliferum, Pennatula rubra, Halipteris finmarchica, Virgularia mirabilis, V. tuberculata, and Protoptilum carpenteri*) were found in Norwegian, Danish, and UK waters. They were most abundant in the Norwegian Trench and the Skagerrak, but were also observed in Devil's Hole.

In addition to the species highlighted, cold-water coral reefs formed by *Lophelia pertusa* and *Madrepora oculata* are also found in the North Sea. They occur primarily in the northern North Sea and in the Norwegian fjords, with some additional locations in Skagerrak.²⁰³ Apart from their importance as biodiversity hotspots,²⁰⁴ they are considered to play an important role as habitats for fish species.^{205,206}

Large sponge aggregations, like those of habitats dominated by *Geodia* spp., occur in Norwegian waters. These aggregations also comprise many other sponge species, like *Mycale lingua*, *Phakellia* spp., *Stryphnus* sp., *Oceanapia robusta*, and *Craniella* spp. They can also be mixed with other important habitats, like coral gardens.

Coral reefs and gorgonian forests

Sponge aggregations

The role of such aggregations for enhancing biodiversity and acting as nursery areas for commercial has previously been recognised.^{207,208,209} During the Oceana North Sea expeditions, many species of fishes and crustaceans were recorded among these sponges, including juveniles of commercial species, such as cod, redfish, Norway pout and edible crab.

Figure 16. Norway haddock (Sebastes viviparus) on cup sponge.



Communities of large algae, like kelp forests, create high-value habitats in wave-exposed rocky bottoms, from the coast down to nearly 80 m depth.²¹⁰ In the North Sea, such communities are more abundant in the northern part, from Scotland to Norway, and are mainly found in coastal waters.

Kelp forests represent one of the most productive marine habitats in the world.²¹¹ In the North Sea specifically, kelp forests represent a very important habitat, comprising species that include *Alaria esculenta*, *Laminaria digitata*, *L. hyperborea*, *L. ochroleuca* and *Saccharina latissima*. They play a significant role as nursery habitat for many organisms, including fish like *Labrus bergylta*, *Gadus morhua* and *Myoxocephalus scorpius*.^{212,213,214}

Unfortunately, kelp forests globally – and in Europe – are in decline.^{210,215} As a result of this worrying trend, kelp forests in the North Sea are in the process of being listed as threatened

Macroalgal communities

and/or declining by OSPAR. Some species have decreased in specific areas of the North Sea, like *Saccharina latissima* in Skagerrak²¹⁶ and *L. hyperborea* in UK waters,²¹⁷ while others such as *L. digitata* have shown a more general decline.²¹⁰ Meanwhile, warmer-water species like *L. ochroleuca* are spreading northwards, and shifting kelp forest composition.²¹⁴

Seagrass meadows

Eelgrass (Zostera marina) meadow in the Norwegian Trench. © OCEANA/ Carlos Minguell Eelgrass (*Zostera marina*) meadows were once common in the North Sea, but after die-offs in the first decades of the twentieth century, followed by further declines, they have almost disappeared from this sea.¹⁶⁶ Only a few locations with eelgrass meadows remain, such as in the Wadden Sea, but their abundance is very far below historical levels.^{218,219}

This habitat is known to be important for many species, because it acts as feeding and nursery grounds for commercial species,^{213,220,221} including cod.²²²



OTHER KEY HABITATS

Various other habitats must also be considered for their potential importance as EFH. For example, geogenic habitats (e.g., rocks, boulders, stones, cobbles and gravel beds, pockmarks) can play a significant role, such as those described in the case of cod (above).

Some sessile and mobile species, when in large aggregations, can also structure the seabed by creating habitats or 'microhabitats' that are used by many organisms. This is the case for some tunicates (e.g., *Polycarpa* sp., *Molgula manhattensis*), echinoderms (e.g., *Gracilechinus acutus*, *Conocrinus lofotensis*, and various brittle stars), stalked bryozoans (e.g., *Kynetoskias* sp.), giant foraminifera (e.g., *Pelosina arborescens*), and brachiopods (e.g., *Novocrania anomala*, *Terebratulina retusa*).^{223,224,225,226}

Aggregations of echinoderms, brachiopods, tunicates, bryozoans and other benthic invertebrates are known to provide feeding, spawning and/or nursery areas for commercial species worldwide.^{130,227,228,229} As such, they have been recognised not only as EFH, but also as vulnerable marine ecosystems (VMEs).

Recent years have seen an increase in the addition of new artificial hard substrates to the North Sea, in the form of platforms, wind turbines, and rocks. These additions have altered the biodiversity and productivity in local areas,³ and in some cases have enabled threatened and protected species to colonise or recolonise areas.²³⁰

Although they cannot be considered 'the solution' for recovering North Sea biodiversity, these artificial structures can play an important role, in the context of a lack of natural reefs, in some cases due to destruction by human activities. They provide new substrata and shelter for species that have disappeared from other places in the North Sea, and they serve as features where large individuals of commercial species congregate.

For decades, wrecks have played the role of artificial reefs in the North Sea,^{231,232} enhancing biodiversity and providing shelter and substrata for many different organisms. Although they can act as complementary tools for managing the already altered marine environment, they must never replace protection and restoration of natural geological and biological reefs. Artificial reefs As 'OASES'



(a) Gorgonians (Paramuricea placomus)



(c) Cup sponges (Phakellia ventilabrum)



(e) Bamboo coral (Isidella lofotensis)



(g) Sea squirt bed (Polycarpa sp.)

Figure 17. Key habitats in the North Sea. (h): © OCEANA/ Juan Cuetos



(b) Large sponges (Geodia sp.)



(d) Sea pens (Pennatula phosphorea)



(f) Ross worm reef (Sabellaria spinulosa)



(h) Kelp forest (Laminaria digitata)



t has been estimated that the maximum sustainable yield (MSY) of fisheries in the North Sea, if all stocks were exploited at sustainable levels, could reach some 3.4 million tons – more than double the amount of current catches.¹⁰ The increase in biomass at sea that would underlie this increase in catches would be significant: up to 11 million tons.

Unfortunately, under the current situation, many stocks remain subject to unsustainable exploitation.¹⁷ There is clearly substantial room for improvement in North Sea fisheries, if all stocks are to be managed in line with scientific recommendations. In order to achieve proper, science-based management, the governments of all countries whose fleets fish in the North Sea must commit to fisheries management measures and limits that will recover stocks to levels which can produce MSY.

One key tool for achieving this goal is by managing commercial species in accordance with broader ecosystem needs and dynamics, under an ecosystem approach to fisheries management (EAFM), also known as ecosystem-based fisheries management (EBFM). As Zhou *et al.* explain:

"This concept (EBFM) may require reducing exploitation rates on certain target species or groups to protect vulnerable components of the ecosystem. Benefits to society could be maintained or even increased because a greater proportion of the entire suite of harvested species is used." ²³³

As these concepts clearly state, fisheries cannot be managed without considering the environment in which the activity is going on; therefore, fisheries management must also address the inter-relations among species, and between species and their habitats.

Under an ecosystem-based approach, one critical element for managing fisheries is the protection of EFH, to allow stocks to recover. Despite the fact that the CFP emphasises the importance of FSRAs, none have yet been specifically identified or designated as protected under that framework. To reach the estimated 10-20% of coverage that experts have recommended,¹³³ European countries must begin immediately.

These FSRAs must be added to the European network of marine protected areas (MPAs). The protection of some key habitats, like worm reefs, sponge aggregations, and corals gardens, can serve both to enhance biodiversity and safeguard important nursery and/or spawning grounds. These habitats, once protected, can therefore be used as indicators and stepping stones towards achieving more profitable, and socioeconomically and ecologically sound fisheries. Areas of EFH in the North Sea that have already been identified can be easily used in combination with known distributions of key habitats, to identify locations spots that meet the requirements for EFH protection. Many of these key habitats are part of the benthic ecosystem, and their protection can contribute to the target of recovering fish stocks, and more broadly, to achieving 'good environmental status' in the North Sea.

There is hope for recovering seabed ecosystems. An analysis by Allen and Clark¹¹³ estimated that with the complete cessation of demersal trawling, the benthic system could recover and go back to the original state within only five years. Obviously, as the authors mentioned, this would not be the situation in cases "where the deposit or filter feeder function is effectively removed, when a permanent change in the function of the benthic ecosystem may result." Similarly, the potential for recovery is much more limited in cases where human activities had damaged or removed habitats built by long-lived species.

Unfortunately, recovery has not happened in all the places where damaging fishing techniques has been banned or when protection and/or recovery plans have been approved.^{234,235,236,237} By itself, protection is not enough to rebuild benthic ecosystems. Many species need to expand and recolonise to make up habitats that have declined during the past decades. MPAs are normally designated in those few areas where habitats and species remain in good condition, but the role of these protected areas must also be to replenish lost habitats, where possible.

If spatial protection efforts are to be successful, they should target not only those areas that have been relatively well preserved, but also those with a high potential for recovery. The presence, even in small densities, of habitat-forming species must be used to inform the selection of such areas. Such species include tube worms, large molluscs, corals, and sponges, as well as epibenthic fauna that create three-dimensional habitats in soft-bottom areas. These organisms, such as sea pens, bamboo corals, stalked bryozoans and crinoids, sea squirts, and brachiopods, play a significant role in structuring the seabed, yet tend to be less well protected.

A special plan must also be put in place to protect and recover reefs and reefs-like seabeds, like rocky and coarse sediment bottoms. These substrates are relatively scarce in the North Sea, yet play a critical role for supporting biodiversity, including key commercial species such as cod. While reefs are one of the features designated as protected in many North Sea MPAs, their status is poor in many areas, indicating that current measures of protection are insufficient. Expanding and strengthening the protection of these – and other critical – habitats in the North Sea will bring benefits both for biodiversity and for recovering the productivity of North Sea fisheries.



REFERENCES

- 1 Lotze H.K., Lenihan H.S., Bourque B.J. Bradbury R.H., Cooke R.G., Kay M.C., Kidwell S.M., Kirby M.X., Peterson C.H. & J.B. Jackson (2006). Depletion, degradation, and recovery potential of estuaries and coastal seas. *Science*, 312: 1806-1809
- 2 McGlade J.M. (2002). The North Sea large marine ecosystem. In: Large Marine Ecosystems of the North Atlantic Changing States and Sustainability (Sherman K. & Skjoldal H.R., eds.), pp. 339-412. Elsevier, Amsterdam.
- 3 ICES (2018) Greater North Sea Ecoregion Ecosystem Overview. Published 14 December 2018 http://www.ices.dk/sites/pub/Publication%20Reports/Advice/ 2018/2018/GreaterNorthSeaEcoregion_EcosystemOverview.pdf
- 4 Reise K. (2005). Coast of change: habitat loss and transformations in the Wadden Sea. *Helgoland Marine Research*, 59: 9-21.
- 5 Airoldi L. & M.W. Beck (2007). Loss, status and trends for coastal marine habitats of Europe. Oceanography and Marine Biology, An Annual Review, 45: 345-405.
- 6 ICES (no date). Greater North Sea Ecoregion. State of habitat. Available from: http://ices.dk/advice/ESD/Pages/Greater-North-Sea-State-Habitat.aspx
- 7 OSPAR (2008). OSPAR List of Threatened and/or Declining Species and Habitats (Reference Number: 2008-6). Available from: https://www.ospar.org/work-areas/ bdc/species-habitats/list-of-threatened-declining-species-habitats
- 8 ICES (2018). Greater North Sea Ecoregion. ICES Fisheries Overviews. Published 30 November 2018. Available from: https://doi.org/10.17895/ices.pub.4647
- 9 Froese R., Garilao C., Winker H., Coro G., Demirel N., Tsikliras A., Dimarchopoulou D., Scarcella G. & A. Sampang-Reyes (2016). Exploitation and Status of European Stocks. Available from: http://oceanrep.geomar.de/34476/
- 10 Yang J. (1982). The dominant fish fauna in the North Sea and its determination. *Journal of Fish Biology*, 20: 635-643.
- 11 Daan N., Bromley P.J., Hislop J.R.G. & N.A. Nielsen (1990). Ecology of North Sea fish. Netherlands Journal of Sea Research, 26: 343-386.
- 12 Teal L.R. (2011). The North Sea fish community: past, present and future. Background document for the 2011 National Nature Outlook. Wageningen, Wettelijke Onderzoekstaken Natuur & Milieu, WOtwerkdocument 256. 64 pp.
- 13 Sparholt H. (1990). An estimate of the total biomass of fish in the North Sea. ICES Journal of Marine Science, 46(2): 200-210. Available from: https://doi.org/ 10.1093/icesjms/46.2.200
- 14 Knijn R.J., Boon T.W., Heessen H.J.L. & J.R.G. Hislop (1993). Atlas of North Sea fishes: based on bottom-trawl survey data for the years 1985-1987. *ICES Cooperative Research Report*, 194. ICES, Copenhagen. 268 pp.
- 15 Gislason H. (1994). Ecosystem effects of fishing activities in the North Sea. Marine Pollution Bulletin, 29 (6-12): 520-527.
- 16 van Gemert R. & K.H. Andersen (2018). Challenges to fisheries advice and management due to stock recovery, *ICES Journal of Marine Science*, 75(6): 1864-870. Available from: https://doi.org/10.1093/icesjms/fsy084
- 17 ICES (2019). Greater North Sea Ecoregion. ICES Fisheries Overviews. Published 29 November 2019. Available from: https://www.ices.dk/sites/pub/Publication%20 Reports/Advice/2019/2019/FisheriesOverview_GreaterNorthSea_2019.pdf
- 18 EEA (2018). Status of the assessed European fish stocks in relation to Good Environmental Status per regional sea. Available from: https://www.eea.europa.eu/ data-and-maps/indicators/status-of-marine-fish-stocks-3/assessment
- 19 ICES (2019). Cod (*Gadus morhua*) in Subarea 4, Division 7.d, and Subdivision 20 (North Sea, eastern English Channel, Skagerrak). ICES Advice on fishing opportunities, catch, and effort. Greater North Sea ecoregion. Published 8 November 2019. Available from: http://ices.dk/sites/pub/Publication%20Reports/Advice/2019/2019/ cod.27.47d20.pdf
- 20 European Parliament and European Council (2013). Regulation (EU) No 1380/2013 of the European Parliament and of the Council of 11 December 2013 on the Common Fisheries Policy, amending Council Regulations (EC) No 1954/2003 and (EC) No 1224/2009 and repealing Council Regulations (EC) No 2371/2002 and (EC) No 639/2004 and Council Decision 2004/585/EC. *Official Journal of the European Union* L 354: 22-61, 28.12.2013.
- 21 Svelle M., Aarefjord H., Heir H.T. & S. Øverland (1997). Assessment report on fisheries and fisheries related species and habitats issues. Intermediate Ministerial Meeting on the Integration of Fisheries and Environmental Issues, 13-14 March 1997 (Bergen, Norway). Norwegian Ministry of the Environment. 127 pp.

- 22 Garcia S.M., Zerbi A., Aliaume C., Do Chi T. & G. Lasserre (2003). The ecosystem approach to fisheries. Issues, terminology, principles, institutional foundations, implementation and outlook. FAO Fisheries Technical Paper. No. 443. FAO, Rome. 71 pp.
- 23 CBD (2014). The Ecosystem Approach. CBD Guidelines. Secretariat of the Convention on Biological Diversity, Montreal. 50 pp. Available from: https://www.cbd.int/doc/publications/ea-text-en.pdf
- 24 Downing A.S., van Nes E.H., Mooij W.M. & M. Scheffer (2012). The Resilience and Resistance of an Ecosystem to a Collapse of Diversity. *PLOS One*, 2012 7(9): e46135.
- 25 Downing A.L., Brown B.L. & M.A. Lebold (2014). Multiple diversity-stability mechanisms enhance population and community stability in aquatic food webs. *Ecology*, 95: 173-184.
- 26 O'Gorman E.J. & M. C. Emmerson (2009). Perturbations to trophic interactions and the stability of complex food webs. PNAS, 106: 13393-13398.
- 27 Cross J.N., Brown D.W. & J.M. Kurland (1997). Essential Fish Habitat: A New Fisheries Management Tool. NOAA, National Marine Fisheries Service. CM 1997N:10: 9 pp.
- 28 European Commission (2017). Commission Decision (EU) 2017/848 of 17 May 2017 laying down criteria and methodological standards on good environmental status of marine waters and specifications and standardised methods for monitoring and assessment, and repealing Decision 2010/477/EU. Official Journal of the European Union, L125: 43-74, 18.5.2017.
- 29 Weinert M., Mathis M., Kröncke I., Neumann H., Pohlmann T. & H. Reiss (2016). Modelling climate change effects on benthos: Distributional shifts in the North Sea from 2001 to 2099. Estuarine, Coastal and Shelf Science, 175: 157-168.
- 30 Perry A.L., Low P.J., Ellis J.R. & J.D. Reynolds (2005). Climate Change and Distribution Shifts in Marine Fishes. *Science*, 308: 1912-1915.
- 31 Edwards M. & A.J. Richardson (2004). Impact of climate change on marine pelagic phenology and trophic mismatch. *Nature*, 430: 881-884.
- 32 Capuzzo E., Lynam C.P., Barry J., Stephens D., Forster R.M., Greenwood N., McQuatters-Gollop A., Silva T., van Leeuwen S.M. & G.H. Engelhard (2018). A decline in primary production in the North Sea over 25 years, associated with reductions in zooplankton abundance and fish stock recruitment. *Global Change Biology*, 24(1): e352-e364.
- 33 Capuzzo E., Stephens D., Silva T., Barry J. & R.M. Forster (2015). Decrease in water clarity of the southern and central North Sea during the 20th century. *Global Change Biology*, 21(6): 2206-2214.
- 34 Richardson K. & T. Cedhagen (2001). Quantifying pelagic-benthic coupling in the North Sea: Are we asking the right questions? *Senckenbergiana Maritima*, 31(2): 215-224.
- 35 Blenckner T., Llope M., Möllmann C., Voss R., Quaas M.F., Casini M., Lindegren M., Folke C. & N.C. Stenseth (2015). Climate and fishing steer ecosystem regeneration to uncertain economic futures. *Proceedings of the Royal Society B: Biological Sciences*, 282(1803): 20142809.
- 36 Andersen, J.H. & Stock, A. (eds.) (2013). Human uses, pressures and impacts in the eastern North Sea. Aarhus University, DCE – Danish Centre for Environment and Energy. Technical Report from DCE – Danish Centre for Environment and Energy No. 18. 136 pp. Available from: http://www.dmu.dk/Pub/TR18.pdf
- 37 MIE-MEA (2012). Marine Strategy for the Netherlands part of the North Sea 2012-2020, Part 1. Ministry of Infrastructure and the Environment Ministry of Economic Affairs. October 2012. 136 pp. Available from: https://www.noordzeeloket.nl/en/functions-and-use/natuur/@166937/marine-strategy-0/
- 38 Callaway R., Engelhard G.H., Dann J., Cotter J. & H. Rumohr (2007). A century of North Sea epibenthos and trawling: comparison between 1902-1912, 1982-1985 and 2000. Marine Ecology Progress Series, 346: 27-43.
- 39 Macfadyen G., Huntington T. & R. Cappell (2009). Abandoned, lost or otherwise discarded fishing gear. UNEP Regional Seas Reports and Studies No. 185; FAO Fisheries and Aquaculture Technical Paper. No. 523. UNEP/FAO, Rome. 115 pp.
- 40 Brown J., Macfadyen G., Huntington T., Magnus J. & J. Tumilty (2005). Ghost Fishing by Lost Fishing Gear. Final Report to DG Fisheries and Maritime Affairs of the European Commission. Fish/2004/20. Institute for European Environmental Policy / Poseidon Aquatic Resource Management Ltd joint report.
- 41 Kneib R.T. (1991). Indirect effects in experimental studies of marine soft-sediment communities. *American Zoologist*, 31: 874-885.

- 42 Camphuysen C.J., Calvo B., Durinck J. Ensor K., Follestad A., Furnress R.W., Garthe. S. Leaper G. Skov H., Tasker M.L. & C.J.N. Winter (1995). Consumption of discards by seabirds in the North Sea. Final report EC DG XIV research contract BIOECO/93/10. NIOZ-rapport 1995-5, Netherlands Institute for Sea Research, Texel, 202 pp.
- 43 Frid C.L.J., Hansson S., Ragnarsson S.A., Rjinsdorp A. & S.A. Steingrimsson (1999). Changing levels of predation on benthos as a result of exploitation of fish populations. *Ambio*, 28: 578-582.
- 44 Frid C.L.J. & R.A. Clark (2000). Long-term changes in North Sea benthos: Discerning the role of fisheries. In: Ecosystem effects of fishing (Kaiser, M. & de Groot S.J., eds.), pp. 198-216: Blackwell Scientific, Oxford.
- 45 Jennings S. & M.J. Kaiser (1998). The effects of fishing on marine ecosystems. Advances in Marine Biology, 34: 201-352.
- 46 Kaiser M.J., Collie J.S., Hall S.J., Jennings S. & I.R. Poiner (2002). Modification of marine habitats by trawling activities: prognosis and solutions. *Fish and Fisheries*, 3: 114-136.
- 47 Jennings S., Pinnegar J.K., Polunin N.V.C. & K.J. Warr (2001). Impacts of trawling disturbance on the trophic structure of benthic invertebrate communities. *Marine Ecology Progress Series*, 213: 127-142.
- 48 Collie J.S., Hall S.J., Kaiser M.J. & I.R. Poiner (2000). A quantitative analysis of fishing impacts on shelf-sea benthos. *Journal of Animal Ecology*, 69: 785-798.
- 49 MacDonald D.S., Little M., Eno N.C. & K. Hiscock (1997). Disturbance of benthic species by fishing activities: a sensitivity index. *Aquatic Conservation-Marine and Freshwater Ecosystems*, 7: 257-268.
- 50 ICES (2018). Technical Service. Greater North Sea and Celtic Seas Ecoregions. OSPAR request on the production of spatial data layers of fishing intensity/ pressure. 8 pp. Available from: https://doi.org/10.17895/ices.pub.4508
- 51 ICES (2017) Technical Service. OSPAR request on the production of spatial data layers of fishing intensity/pressure. 8 pp. Available from: https://doi.org/10.17895/ ices.advice.4683
- 52 Eigaard O.R., Bastardie F., Hintzen N.T., Buhl-Mortensen L., Buhl-Mortensen P., Catarino R., Dinesen G.E., Egekvist J., Fock H.O., Geitner K., Gerritsen H.D., Marín González M., Jonsson P., Kavadas S., Laffargue P., Lundy M., Gonzalez-Mirelis G., Nielsen J.R., Papadopoulou N., Posen P.E., Pulcinella J., Russo T., Sala A., Silva C., Smith C.J., Vanelslander B. & A.D. Rijnsdorp (2017). The footprint of bottom trawling in European waters: distribution, intensity, and seabed integrity. *ICES Journal of Marine Science*, 74:847-865.
- 53 Rijnsdorp A.D., van Leeuwen P.I., Daan N. & H.J.L. Heessen (1996). Changes in abundance of demersal fish species in the North Sea between 1906-1909 and 1990-1995. *ICES Journal of Marine Science*, 53(6): 1054-1062.
- 54 de Groot S.J. & H. Lindeboom (1994). Environmental impact of bottom gears on benthic fauna in relation to natural resources management and protection of the North Sea. RIVO-DLO Report No. C026/94. Netherlands Institute for Sea Research, Texel. 257 pp.
- 55 Clark R.A & C.L.J. Frid (2011). Long-term changes in the North Sea ecosystem. *Environmental Reviews*, 9(3): 131-187.
- 56 Lynama C.P., Llope M., Möllmann C., Helaouët P., Bayliss-Brown G.A. & N.C. Stenseth (2017). Interaction between top-down and bottom-up control in marine food webs. PNAS, 114(8): 1952-1957.
- 57 Beukhof S., Dencker T.S., Pecuchet L., & M. Lindegren (2019). Spatio-temporal variation in marine fish traits reveals community-wide responses to environmental change. *Marine Ecology Progress Series*, 610: 205-222.
- 58 European Environment Agency (2016). Distribution shifts of marine species. Available from: https://www.eea.europa.eu/data-and-maps/indicators/northwardmovement-of-marine-species-2/assessment
- 59 Alvarez-Fernandez S., Lindeboom H.J. & E. Meesters (2012). Temporal changes in plankton of the North Sea: Community shifts and environmental drivers. *Marine Ecology Progress Series*, 462: 21-38.
- 60 Reid, P. C., Battle, E. J. V., Batten, S. D., & K.M. Brander (2000). Impacts of fisheries on plankton community structure. *ICES Journal of Marine Science*, 57: 495-502.
- 61 Heath M.R. (2005). Changes in the structure and function of the North Sea fish foodweb, 1973-2000, and the impacts of fishing and climate. *ICES Journal of Marine Science*, 62(5): 847-868.
- 62 Kirby R.R., Beaugrand G. & J.A. Lindley (2009). Synergistic Effects of Climate and Fishing in a Marine Ecosystem. *Ecosystems*, 12(4): 548-561.

- 63 Frid C.L.J., Harwood K.G., Hall S.J. & J.A. Hall (2000). Long-term changes in the benthic communities on North Sea fishing grounds. *ICES Journal of Marine Science*, 57: 1303-1309.
- 64 Frid C.L.J., Revill A., Clark R.A. & P. Percival (2000) Fishing, the environment and technological advance. ENSUS 2000 International Conference on Marine Science and Technology for Environmental Sustainability. pp. 109-118. University of Newcastle upon Tyne Press, Newcastle.
- 65 Garthe S., Camphuysen C.J. & R.W. Furness (1996). Amounts of discards by commercial fisheries and their significance for food for seabirds in the North Sea. *Marine Ecology Progress Series*, 136: 1-11.
- 66 Quirijns F., & M. Pastoors (eds.) (2014). Discard Atlas of North Sea fisheries. IMARES Wageningen UR, Wageningen. 80 pp.
- 67 Kelleher K. (2005). Discards in the world's marine fisheries. An update. FAO Fisheries Technical Paper. No. 470. FAO, Rome. 2005. 131 pp.
- 68 Catchpole T.L., Frid C.L.J. & T.S. Gray (2005). Discards in North Sea Fisheries: causes, consequences and solutions. *Marine Policy*, 29: 421-430.
- 69 Depestele J., Vandemaele S., Vanhee W., Polet H., Torreele E., Leirs H. & M. Vincx (2011). Quantifying causes of discard variability: an indispensable assistance to discard estimation and a paramount need for policy measures. *ICES Journal of Marine Science*, 68(8): 1719-1725.
- 70 Dickey-Collas M., Pastoors M.A. & O.A. van Keeken (2007). Precisely wrong or vaguely right: simulations of noisy discard data and trends in fishing effort being included in the stock assessment of North Sea plaice. *ICES Journal of Marine Science*, 64: 1641-1649.
- 71 ICES (2010). Report of the working group on the assessment of demersal stocks in the North Sea and Skagerrak, 5-11 May 2010. Copenhagen, Denmark. ICES CM2010/ACOM13.
- 72 Enever R., Revill A.S. & A. Grant (2009). Discarding in the North Sea and on the historical efficacy of gear-based technical measures in reducing discards. *Fisheries Research*, 95: 40-46.
- 73 Catchpole T.L., Gray T.S. & C.L.J. Frid (2005). A Multidisciplinary Study of Discarding in North Sea Fisheries. ICES CM 2005/V:09. Theme Session on Fishers' Perceptions and Responses in Management Implementation. 7 pp.
- 74 Pascoe S. & A. Revill (2004). Costs and benefits of bycatch reduction devices in European Brown shrimp trawl fisheries. *Environmental and Resource Economics*, 27:43-64.
- 75 European Commission (2017). Commission Delegated Regulation (EU) 2018/189 of 23 November 2017 amending Delegated Regulation (EU) No 1395/2014 establishing a discard plan for certain small pelagic fisheries and fisheries for industrial purposes in the North Sea. *Official Journal of the European Union*, L 36:4-7, 9.2.2018.
- 76 European Commission (2018). Commission Delegated Regulation (EU) 2018/2035 of 18 October 2018 specifying details of implementation of the landing obligation for certain demersal fisheries in the North Sea for the period 2019-2021. Official Journal of the European Union, L327: 17-26, 21.12.2018.
- 77 Catchpole T., Frid C.L.J. & T.S Gray (2006). Importance of discards from the English *Nephrops norvegicus* fishery in the North Sea to marine scavengers. *Marine Ecology Progress Series*, 313: 215-226.
- 78 Ramsay K., Kaiser M.J., Moore P.G. & R.N. Hughes (1997). Consumption of fisheries discards by benthic scavengers: utilization of energy subsidies in different marine habitats. *Journal of Animal Ecology*, 66: 884-896.
- 79 Furness R.W., Edwards A.E. & D. Oro (2007). Influence of management practices and of scavenging seabirds on availability of fisheries discards to benthic scavengers. *Marine Ecology Progress Series*, 350: 235-244.
- 80 Groenewold S. & M. Fonds (2000). Effects on benthic scavengers of discards and damaged benthos produced by the beam-trawl fishery in the southern North Sea. *ICES Journal of Marine Science*, 57(5): 1395-1406.
- 81 Jennings S. & J.L. Blanchard (2004). Fish abundance with no fishing: predictions based on macroecological theory. *Journal of Animal Ecology*, 73: 632-642.
- 82 Christensen V., Guénette S., Heymans J.J., Walters C.J., Watson R., Zeller D. & D. Pauly (2003). Hundred-year decline of North Atlantic predatory fishes. *Fish and Fisheries*, 4: 1-24.
- 83 Myers R.A. & B. Worm (2003). Rapid worldwide depletion of predatory fish communities. *Nature*, 423: 280-283.

- 84 Thurstan R.H., Brockington S. & C.M. Roberts (2010). The effects of 118 years of industrial fishing on UK bottom trawl fisheries. *Nature Communications* 1:15.
- 85 DEFRA (2019). Biodiversity 2020: A strategy for England's wildlife and ecosystem services. Indicators - revised. 5 December 2019. 180 pp. Available from: https://assets.publishing.service.gov.uk/government/uploads/system/uploads/ attachment_data/file/850376/England_biodiversity_indicators_2019_rev2.pdf
- 86 OSPAR (2010). The OSPAR system of Ecological Quality Objectives for the North Sea, a contribution to OSPAR's Quality Status Report 2010. OSPAR Commission, London. 16 pp.
- 87 Rijnsdorp A.D. & F.A. van Beek (1991). Changes in the growth of plaice *Pleuronectes* platessa L. and sole Solea solea (L.) in the North Sea. Netherlands Journal of Sea Research, 27: 441-457.
- 88 Lindeboom H.J. & S.J. de Groot (1998). IMPACT-II: The effects of different types of fisheries on the North Sea and Irish Sea benthic ecosystems. NIOZ-Rapport 1998-1. RIVO-DLO Report C003/98.. Netherlands Institute for Sea Research, Den Burg. 404 pp.
- 89 de Veen J.F. (1976). On changes in some biological parameters in the North Sea sole (Solea solea L.). Journal de Conseil International pour l'Exploration de la Mer, 37: 60-90.
- 90 Bergman M.J.N. & J.W. Santbrink (1994). Direct effects of beam trawling on macrofauna in sandy areas off the Dutch coast. NIOZ Rapport 1994-11: 179-208.
- 91 Santbrink J.W. & M.J.N. Bergman (1994). Direct effects of beam trawling on macrofauna in a soft bottom area in the southern North Sea. NIOZ-Rapport 1994-11: 147-178.
- 92 Rijnsdorp A.D. & P.I. van Leeuwen (1996). Changes in growth of North Sea plaice since 1950 in relation to density, eutrophication, beam-trawl effort, and temperature. ICES Journal of Marine Science, 53: 1199-1213
- 93 Daan N., Gislason H. Pope G.C. & J.C. Rice (2005). Changes in the North Sea fish community: evidence of indirect effects of fishing? *ICES Journal of Marine Science*, 62(2): 177-188.
- 94 OSPAR (2010). Background Document for Common skate (*Dipturus batis*). Biodiversity Series. OSPAR Commission. 20 p. Available from: https://www.ospar.org/ documents?d=7227
- 95 Dulvy N.K., Notarbartolo di Sciara G., Serena F., Tinti F., Ungaro N., Mancusi C. & J. Ellis (2006). Dipturus batis. The IUCN Red List of Threatened Species 2006: e.T39397A10198950. Available from: http://dx.doi.org/10.2305/IUCN.UK.2006. RLTS.T39397A10198950.en. Downloaded on 28 August 2018
- 96 Philippart C.J.M. (1998). Long-term impact of bottom fisheries on several by-catch species of demersal fish and benthic invertebrates in the south-eastern North Sea. *ICES Journal of Marine Science*, 55: 342-352.
- 97 Clausen L.W., Rindorf A., van Deurs M., Cickey-Collas M. & N.T. Hintzen (2017). Shifts in North Sea forage fish productivity and potential fisheries yield. *Journal of Applied Ecology*, 55(3): 1092-1101.
- 98 Robinson L.A. & C.L. Frid (2008). Historical marine ecology: examining the role of fisheries in changes in North Sea benthos. *Ambio*, 37(5): 362-371.
- 99 AquaSense (2001). Distribution and threats of Arctica islandica A. islandica as an example for listing of species and habitats subject to threat or rapid decline. Sponsor: The Netherlands Directorate General of Public Works and Water Management (RWS). North Sea Directorate. Report No. 1738., 39 pp.
- 100 Witbaard R. & M.J.N. Bergman (2003). The distribution and population structure of the bivalve Arctica islandica L. in the North Sea: what possible factors are involved? *Journal of Sea Research*, 50: 11-25.
- 101 ICES (2007). Structure and Dynamics of the North Sea Benthos. ICES Cooperative Research Report, 288. 258 pp.
- 102 Witbaard R. & Klein R. (1994). Long-term trends on the effects of the southern North Sea beamtrawl fishery on the bivalve mollusc *Arctica islandica* L. (Mollusca, bivalvia). *ICES Journal of Marine Science*, 51: 99-105.
- 103 Piet G.J., Rijnsdorp A.D., Bergman M.J.N., van Santbrink J.W., Craeymeersch J. & J. Buys (1998). A quantitative evaluation of the impact of beamtrawl fishery on benthic fauna in the southern North Sea. In:) The distribution of benthic macrofauna in the Dutch sector of the North Sea in relation to the micro distribution of beam trawling (Bergman M.J.N., van Santbrink J.W., Piet, G.J. & A.D. Rijnsdorp, eds.). Final report. 1998. BEON Rapport No. 98-2. pp. 5-15.

- 104 Fonds M. (ed.) (1991). Measurements of the catch composition and survival of benthic animals in beam trawl fishery for sole in the southern North Sea. In: BEON. Effects of beamtrawl fishery on the bottom fauna in the North Sea. II - The 1990 Studies. BEON Report 13. 85 pp.
- 105 Epple V.M., Brey T., Witbaard R., Kuhnert H. & J. Päzolt (2006). Sclerochronological records of *Arctica islandica* from the inner German Bight. *The Holocene*, 16: 763-769.
- 106 Butler P.G., Wanamaker A.D. Jr., Scourse J.D., Richardson C.A. & D.J. Reynolds (2013). Variability of marine climate on the North Icelandic shelf in a 1357-year proxy archive based on growth increments in the bivalve *Arctica islandica*. *Palaeogeography*, *Palaeoclimatology*, *Palaeoecology*, 373:141-151.
- 107 Franke H.D. & L. Gutow (2004). Long-term changes in the macrozoobenthos around the rocky island of Helgoland (German Bight, North Sea) *Helgoland Marine Research*, 58: 303-310.
- 108 Gercken J. & A. Schmidt (2014). Current Status of the European Oyster (Ostrea edulis) and Possibilities for Restoration in the German North Sea. Bundesamt für Naturschutz. 88 pp. Available from: https://www.bfn.de/fileadmin/BfN/ meeresundkuestenschutz/Dokumente/2015-06-02_Auster_Machbarkeitsstudiebarrierefrei-english.pdf
- 109 Hagmeier A. & R. Kändler (1927). Neue Untersuchungen im nordfriesischen Wattenmeer und auf den fiskalischen Austernbänken. Aus der Biologischen Anstalt auf Helgoland und deren Zweiglaboratorium in List a. *Sylt*, 16(6): 1-90.
- 110 Callaway R., Engelhard G.H., Dann J., Cotter J. & H. Rumohr (2007). A century of North Sea epibenthos and trawling: comparison between 1902-1912, 1982-1985 and 2000. *Marine Ecology Progress Series*, 346: 27-43.
- 111 OSPAR (2009). OSPAR Background for Ocean quahog Arctica islandica. Bodiversity Series. OSPAR Commission. 20 pp. Available from: https://qsr2010.ospar.org/media/ assessments/Species/P00407_Ocean_quahog.pdf
- 112 Caspers H. (1950): Die Lebensgemeinschaft der Helgoländer Austernbank. Helgoländer wiss. *Meeresunters*, 3: 119-169.
- 113 Allen J.I. & K.R. Clarke (2007). Effects of demersal trawling on ecosystem functioning in the North Sea: a modelling study. *Marine Ecology Progress Series*, 336: 63-75.
- 114 Trimmer M., Petersen J., Sivyer D.B., Mills C., Young E. & E.R. Parker (2005). Impact of long-term benthic trawl disturbance on sediment sorting and biogeochemistry in the southern North Sea. *Marine Ecology Progress Series*, 298: 79-94.
- 115 Thrush S.F. & P.K. Dayton (2002). Disturbance to Marine Benthic Habitats by Trawling and Dredging: Implications for Marine Biodiversity. *Annual Review of Ecology and Systematics*, 33: 449-473.
- 116 Churchill J. (1989). The effect of commercial trawling on sediment resuspension and transport over the Middle Atlantic Bight continental shelf. *Continental Shelf Research*, 9: 841-864.
- 117 Currie D.R. & G.D. Parry (1996). Effects of scallop dredging on a soft sediment community: a large-scale experimental study. *Marine Ecology Progress Series*, 134: 131-150.
- 118 Mayer L.M., Schick D.F., Findlay R.H. & D.L. Rice (1991). Effects of commercial dragging on sediment organic matter. *Marine Environmental Research*, 31: 249-261.
- 119 Palanques A., Guillen J. & P. Puig (2001). Impact of bottom trawling on water turbidity and muddy sediment of an unfished continental shelf. *Limnology and Oceanography*, 46: 1100-1110.
- 120 Krost P., Bernhard M., Werner F. & W. Hukriede (1990). Otter trawl tracks in Kiel Bay (Western Baltic) mapped by side-scan sonar. *Meeresforschung*, 32: 344-353.
- 121 Pilskaln C.H., Churchill J.H. & L.M. Mayer (1998). Resuspension of sediment by bottom trawling in the Gulf of Maine and potential geochemical consequences. *Conservation Biology*, 12: 1223-1229.
- 122 Paradis S., Puig P., Masqué P., Juan-Díaz X., Martín J. & A. Palanques (2017). Bottom-trawling along submarine canyons impacts deep sedimentary regimes. *Scientific Reports*, 7: 43332.
- 123 Caddy J.F. (1973). Underwater observations on tracks of dredges and trawls and some effects of dredging on a scallop ground. *Journal of the Fisheries Research Board of Canada*, 30: 173-80.
- 124 Langton R.W. & W.E. Robinson (1990). Faunal association on scallop grounds in the Western Gulf of Maine. *Journal of Experimental Marine Biology and Ecology*, 144: 157-71.

- 125 Griffith J., Kadin M., Nascimnento F.J.A., Tamelander T., Törnroos A., Bonaglia S., Bonsdorff E., Büchert V., Gårdmanrk A., Järnström M., Kotta J., Lindegren M., Nordström M.C., Norkko A., Olsson J., Weigel B., Zydelis R., Blenckner T., Niiranen S. & M. Winder (2017). The importance of benthic-pelagic coupling for marine ecosystem functioning in a changing world. *Global Change Biology*, 23(6): 2179-2196.
- 126 Baustian M.M., Hansen G.J.A., de Kluijver A., Robinson K., Henry E.N., Knoll L.B., Rose K.C. & C.C. Carey (2014). Linking the bottom to the top in aquatic ecosystems: mechanisms and stressors of benthic-pelagic coupling. Eco-DAS X Chapter 4, 38-60.
- 127 Kirby R.R., Beaugrand G., Lindley J.A., Richardson A.J., Edwards M. & P.C. Reid (2007). Climate effects and benthic-pelagic coupling in the North Sea. *Marine Ecology Progress* Series, 330: 31-38.
- 128 Kemp W.M., Boynton W.R., Adolf J.E., Boesch D.F., Boicourt W.C., Brush G., Cornwell J.C., Fisher T.R., Glibert P.M., Hagy J.D., Harding L.W., Houde E.D., Kimmel D.G., Miller W.D., Newell R.I.E., Roman M.R., Smith E.M. & J.C. Stevenson (2005). Eutrophication of Chesapeake Bay: historical trends and ecological interactions. *Marine Ecology Progress Series*, 303: 1-29.
- 129 OSPAR (2003). OSPAR Recommendation 2003/3 on a Network of Marine Protected Areas. OSPAR Convention for the Protection of the Marine Environment of the North-East Atlantic. Meeting of the OSPAR Commission. Bremen, 23-27 June 2003. Annex 9. (Ref. § A-4.44a).
- 130 STECF (2006). Scientific, Technical and Economic Committee for Fisheries opinion on 'sensitive and essential fish habitats in the Mediterranean Sea'. 6-10 March 2006, Rome. Commission staff working paper. 48 pp.
- 131 ICES (2016). Report of the Workshop on Vulnerable Marine Ecosystem Database (WKVME), 10-11 December 2015, Peterborough, UK. ICES CM 2015/ACOM:62. 42 pp.
- 132 Kraufvelin P., Pekcan-Hekim Z., Bergström U., Florin A-B., Lehikoinen A., Mattila J. & J. Olsson (2016). Essential fish habitats (EFH). Conclusions from a workshop on the importance, mapping, monitoring, threats and conservation of coastal EFH in the Baltic Sea. Nordic Council of Ministers. 94 pp.
- 133 Roberts C. & J.P. Hawkins (2012). Establishment of Fish Stock Recovery. Directorate-General for Internal Policies. Policy Department B: Structural and Cohesion Policies. Fisheries. 66 pp. Available from: http://www.europarl.europa.eu/ RegData/etudes/note/join/2012/495827/IPOL-PECH_NT(2012)495827_EN.pdf
- 134 Sundblad G., Bergström U. & A. Sandström (2011). Ecological coherence of marine protected area networks: a spatial assessment using species distribution models. *Journal of Applied Ecology*, 48, 112-120.
- 135 MMO (2016). Follow on to the Development of Spatial Models of Essential Fish Habitat for the South Inshore and Offshore Marine Plan Areas. A report produced for the Marine Management Organisation. MMO Project No. 1096. 142 p.
- 136 Thangstad T., Dyb J.E., Jónsson E., Laurenson C., Ofstad L.H., & S.A. Reeves (2003). Anglerfish (*Lophius* spp.) in Nordic and European Waters. Status of Current Knowledge and ongoing research. Nordic Council of Ministers. 56 pp.
- 137 Bowman A. (1920). The eggs and larvae of the angler (*Lophius piscatorius* L.) in Scottish waters. A review of our present knowledge of the life history of the angler. Scientific Investigations, Fishery Board of Scotland 1919, No II: 1-42.
- 138 Hislop J.R.G., Gallego A., Heath M.R., Kennedy F.M., Reeves S.A. & P.J. Wright (2001). A synthesis of the early life history of the anglerfish, *Lophius piscatorius* (Linnaeus 1758) in northern British waters. *ICES Journal of Marine Science*, 58: 70-86.
- 139 González-Irusta J.M. & P.J. Wright (2016). Spawning grounds of haddock (*Melanogrammus aeglefinus*) in the North Sea and West of Scotland. *Fisheries Research*, 183: 180-191.
- 140 Ellis J.R., Milligan S.P., Readdy L., Taylor N. & M.J. Brown (2012). Spawning and nursery grounds of selected fish species in UK waters. Science Series Technical Report No. 147. Cefas, Lowestoft. 56 pp.
- 141 Sundby S., Kristiansen T., Nash R. & T. Johannessen (2017). Dynamic Mapping of North Sea Spawning -Report of the KINO Project. Havforskningsinstituttet, Bergen, 195 pp.
- 142 Loots C., Vaz S., Koubbi P., Planque B., Coppin F. & Y. Verin (2010). Inter-annual variability of North Sea plaice spawning habitat. *Journal of Sea Research*, 64: 427-435.
- 143 Loots C., Vaz S., Planque B. & P. Koubbi (2010). Spawning distribution of North Sea plaice and whiting from 1980 to 2007. *Journal of Oceanography, Research and Data*, 3: 77-95.

- 144 Bergstad O. A., Høines A.S. & E.M. Krüger-Johnsen (2001). Spawning time, age and size at maturity, and fecundity of sandeel, *Ammodytes marinus*, in the north-eastern North Sea and in unfished coastal waters off Norway. *Aquatic Living Resources*, 14: 293-301.
- 145 Worsøe L.A., Horsten M.B. & E. Hoffmann (2002). Gyde- og opvækstpladser for kommercielle fiskearter i Nordsøen, Skagerrak og Kattegat. Danmarks Fiskeriundersøgelser, Charlottenlund. DFU Report No. 118-02. 24 pp.
- 146 Warnar T., Huwer B., Vinther M., Egekvist J., Sparrevohn C.R., Kirkegaard E., Dolmer P., Munk P. & T.K. Sørensen (2012). Fiskebestandenes struktur. Fagligt baggrundsnotat til den danske implementering af EU's havstrategidirektiv. National Institute of Aquatic Resources, Technical University of Denmark, Charlottenlund. DTU Aqua Report No. 254-2012. 145 pp.
- 147 Savina M. Lunghi M. Archambault B. Baulier L. Huret M. & O. Le Pape (2016). Sole larval supply to coastal nurseries: Interannual variability and connectivity at interregional and interpopulation scales. *Journal of Sea Research*, 111: 1-10.
- 148 Lelievre S., Vaz S., Martin C.S. & C. Loots (2014). Delineating recurrent fish spawning habitats in the North Sea. *Journal of Sea Research*, 91: 1-14.
- 149 Petitgas P. (Ed.) (2010). Life cycle spatial patterns of small pelagic fish in the Northeast Atlantic. *ICES Cooperative Research Report*, 306. 93 pp.
- 150 Bils F., Kanstinger P., Kloppmann M.H.F. & M.A Peck (2012). Habitat partitioning by fish larvae among coastal, offshore and frontal zones in the southern North Sea. *Aquatic Biology*, 15: 237-250.
- 151 Rijnsdorp A.D. & P.I. van Leeuwen (1996). Changes in growth of North Sea plaice since 1950 in relation to density, eutrophication, beam-trawl effort, and temperature. *ICES Journal of Marine Science*, 53: 1199-1213
- 152 Rogers S.I., Millner R.S. & T.A. Mead (1998). The distribution and abundance of young fish on the east and south coast of England (1981 to 1997). Science Series Technical Report No. 108. Cefas, Lowestoft. 130 pp.
- 153 Poxton M.G. & N.A. Nasir (1985). The Distribution and Population Dynamics of O-group Plaice (*Pleuronectes platessa* L.) on Nursery Grounds of the Firth of Forth. *Estuarine, Coastal and Shelf Science*, 21: 845-857.
- 154 Marine Scotland. (2019). Marine Scotland MAPS NMPi (National Marine Plan interactive). https://marinescotland.atkinsgeospatial.com/nmpi/default.aspx?layers=654
- 155 EMODnet. (2019). Seabed Habitats. Available from: https://www.emodnet.eu/portals
- 156 European Environment Agency. (2019). Datasets. Available from: https://www.eea. europa.eu/data-and-maps/data/
- 157 Flanders Marine Institute. (2019). Maritime Boundaries Geodatabase, version 11. Available from: https://doi.org/10.14284/382
- 158 Koski M., Jónasdóttir S.H. & E. Bagøien (2001). Biological processes in the North Sea: vertical distribution and reproduction of neritic copepods in relation to environmental factors. *Journal of Plankton Research*, 33(1): 63-84.
- 159 Hüssy K., St. John M.A. & U Bóttcher (1997). Food resource utilization by juvenile Baltic cod *Gadus morhua*: A mechanism potentially influencing recruitment success at the demersal juvenile stage? *Marine Ecology Progress Series*, 155: 199-208.
- 160 Fransz H.G., Colebrook J.M., Gamble J.C. & M. Krause (1991). The zooplankton of the North Sea. Netherlands Journal of Sea Research, 28(1-2): 1-52.
- 161 Reubens J.T., De Rijcke M., Degraer S. & M. Vincx (2013). Diel variation in feeding and movement patterns of juvenile Atlantic cod at offshore wind farms. *Journal of Sea Research*, 85: 214-211.
- 162 Grabowski J.H., Conroy C.W., Gittman R.K., Kelley J.T., Sherman S., Sherwood G.D. & G. Wippelhauser (2018) Habitat Associations of Juvenile Cod in Nearshore Waters. *Reviews in Fisheries Science & Aquaculture*, 26(1): 1-14.
- 163 Lilley R.J. & R.K.F. Unsworth (2014). Atlantic Cod (*Gadus morhua*) benefits from the availability of seagrass (*Zostera marina*) nursery habitat. *Global Ecology and Conservation*, 2: 367-377.
- 164 Tutin T.G. (1942). Zostera L. The Journal of Ecology, 30: 217-226.
- 165 Waycott M., Duarte C.M., Carruthers T.J.B., Orth R.J., Dennison W.C., Olyarnik S., Calladine A., Fourqurean J.W., Heck K.L., Jr., Hughes A.R., Kendrick G.A., Kenworthy W.J., Short F.T. & S.L. Williams (2009). Accelerating loss of seagrass across the globe threatens coastal ecosystems. *PNAS*, 106(30): 12377-12381.
- 166 OSPAR (2009). Background document for Zostera beds, Seagrass beds. Biodiversity Series. OSPAR Commission. 38 pp. Available from: https://www.ospar.org/ documents?d=7190

- 167 Lough R.G. (2010). Juvenile cod (*Gadus morhua*) mortality and the importance of bottom sediment type to recruitment on Georges Bank. *Fisheries Oceanography*, 19: 159-181.
- 168 Auster P.J., Lindholm J., Link J.S., Kilgour M., Heupel E. & A. Tamsett-Verkade (2013). Ambush predators in juvenile cod habitat: important element of the recruitment bottleneck? Poster presentation ICES/NAFO Symposium on "Gadoid Fisheries: the Ecology and Management of Rebuilding." St. Andrews, Canada, 14-18 October 2013.
- 169 Lindholm J.B., Auster P.J. & L.S. Kaufman (1999). Habitat-mediated survivorship of juvenile (0-year) Atlantic cod Gadus morhua. Marine Ecology Progress Series, 180: 247-245.
- 170 Wilson R.J., Speirs D.C., Sabatino A. & M.R. Heath (2018). A synthetic map of the north-west European Shelf sedimentary environment for applications in marine science. *Earth System Science Data*, 10: 109-130.
- 171 Walday M. & T. Kroglund (2017). Europe's biodiversity biogeographical regions and seas. Seas around Europe. The North Sea - bottom trawling and oil/gas exploitation. European Environment Agency. 31 pp.
- 172 Duineveld G.C.A., Künitzer A., Niermann U., De Wilde P.A.W.J. & J.S. Gray (1991). The Macrobenthos of the North Sea. *Netherlands Journal of Sea Research*, 28(1-2): 53-65.
- 173 Edwards E. (1966). Mating Behaviour in the European Edible Crab (*Cancer pagurus* L.). *Crustaceana*, 10(1): 23-30.
- 174 Thompson B.M., Lawler A.R. & D.B. Bennett (1995). Estimation of the spatial distribution of spawning crabs (*Cancer pagurus* L.) using larval surveys of the English Channel. *ICES Marine Science Symposia*, 199: 139-150.
- 175 Naylor J.K., Taylor E.W. & D.B. Bennett (1999). Oxygen uptake of developing eggs of *Cancer pagurus* (Crustacea: Decapoda: Cancridae) and consequent behaviour of ovigerous females. *Journal of the Marine Biological Association of the United Kingdom*, 79: 305-315.
- 176 Tallack S. (2007). The reproductive cycle and size at maturity observed in *Cancer* pagurus in the Shetland Islands, Scotland. *Journal of the Marine Biological Association* of the United Kingdom, 87(5): 1181-1189.
- 177 Bennett D.B. (1995). Factors in the life history of the edible crab (*Cancer pagurus* L.) that influence modelling and management. *ICES Marine Science Symposia*, 199: 89-98.
- 178 Ungfors A. (2007). Sexual maturity of the edible crab (*Cancer pagurus*) in the Skagerrak and the Kattegat, based on reproductive and morphometric characters. *ICES Journal of Marine Science*, 64: 318-327.
- 179 Siddeek M.S.M., Sainte-Marie B., Boutillier J & G. Bishop (2004). Comparison of reference points estimated using a size-based method for two high-latitude crab species in the United States and Canada. *Canadian Journal of Fisheries and Aquatic Sciences*, 61: 1404-1430.
- 180 Harrison M.K. & B.J. Crespi (1999). Phylogenetics of Cancer crabs (Crustacea: Decapoda: Brachyura). Molecular Phylogenetics and Evolution, 12, 186-199.
- 181 CEFAS (2017). Edible crab (Cancer pagurus). Cefas Stock Status Report 2017. 18 pp. Available from: https://assets.publishing.service.gov.uk/government/uploads/system/ uploads/attachment_data/file/722904/Cefas_Crab_Stock_Assessment_2017.pdf
- 182 Hill A.E. & R.G. White (1990). The dynamics of Norway lobster (*Nephrops norvegicus* L.) populations on isolated mud patches. *ICES Journal of Marine Science*, 46(2): 167-174.
- 183 Tuck I. D., Atkinson R. J. A. & C.J. Chapman (1994). The structure and seasonal variability in the spatial distribution of *Nephrops norvegicus* burrows. *Ophelia*, 40: 13-26.
- 184 Gramitto M.E. (1998). Moult pattern identification through gastrolith examination of *Nephrops norvegicus* (L.) in the Mediterranean Sea. *Scientia Marina*, 62 (Suppl. 1): 17-23.
- 185 Chapman C.J. (1980). Ecology of juvenile and adult Nephrops. In: The Biology and Management of Lobsters 2. Ecology and Management (Cobb, J.S. & B.F. Phillips, eds.). Academic Press, New York. pp. 143 -178.
- 186 ICES (2018). Norway lobster (Nephrops norvegicus) in Divisions 4.b and 4.c, Functional Unit 5 (central and southern North Sea, Botney Cut-Silver Pit). ICES Advice on fishing opportunities, catch, and effort. Greater North Sea Ecoregion. Version 2: 14 November 2018. Available from: https://doi.org/10.17895/ices.pub.4434
- 187 STECF (2007). Commission Staff Working Document Evaluation of Closed Area Schemes (SGMOS-07-03). Subgroup on Management of Stocks (SGMOS), of the Scientific, Technical and Economic Committee for Fisheries (STECF). STEFC Opinion Expressed During the Plenary Meeting of 5-9 November 2007 in ISPRA. 144 pp.

- 188 STEFC (2007). Report of the Working Group on Evaluation of Closed Areas (STECF SGMOS-07-02). Scientific, Technical and Economic Committee for Fisheries. Brussels, 19-17 March 2007. 39 pp + Annexes.
- 189 Lefcheck J.S., Hughes B.B., Johnson A.J., Pfirrman B.W., Rasher D.B., Smyth A.R., Williams B.L., Beck M.W. & R.J. Orth (2019). Are coastal habitats important nurseries? A meta-analysis. *Conservation Letters*, 2019: e12645.
- 190 Seitz R.D., Wennhage H., Bergström U., Lipcius R.N. & T. Ysebaert (2014). Ecological value of coastal habitats for commercially and ecologically important species. *ICES Journal of Marine Science*, 71:648-65.
- 191 van der Reijden K.J., Koop L., O'Flynn S., Garcia S., Bos O., van Sluis C., Maaholm D.J., Herman P.M.J., Simons D.G., Olff H., Ysebaert T., Snellen M., Govers L.L., Rijnsdorp A.D. & R. Aguilar (2019). Discovery of *Sabellaria spinulosa* reefs in an intensively fished area of the Dutch Continental Shelf, North Sea. *Journal of Sea Research*, 144: 85-94.
- 192 Pearce B., Hill J.M., Wilson C., Griffin R., Earnshaw S. & J. Pitts (2011). *Sabellaria spinulosa* reef ecology and ecosystem services. Marine Research Report. The Crown State. 120 pp.
- 193 Bamber R.N. & P.W. Irving (1997). The differential growth of Sabellaria alveolata (L.) reefs at a power station outfall. *Polychaete Research*, 17: 1-12.
- 194 Gibb N., Tillin H.M., Pearce B. & H. Tyler-Walters (2014). Assessing the sensitivity of *Sabellaria spinulosa* to pressures associated with marine activities. JNCC Report No. 504. JNCC, Peterborough. 72 pp.
- 195 Rabaut M., Vinck M. & S. Degraer (2009). Do *Lanice conchilega* (sandmason) aggregations classify as reefs? Quantifying habitat modifying effects. *Helgoland Marine Research*, 63: 37-46.
- 196 OSPAR (2009). Background document for *Modiolus modiolus* beds. Biodiversity Series. OSPAR Commission. 29 pp. Available from: https://www.ospar.org/ documents?d=7193
- 197 Kent F.E.A, Mair J.M., Newton J., Lindenbaum C., Porter J.S. & W.G. Sanderson (2017). Commercially important species associated with horse mussel (*Modiolus modiolus*) biogenic reefs: A priority habitat for nature conservation and fisheries benefits. *Marine Pollution Bulletin*, 118: 71-78.
- 198 Kent F.E.A., Gray M.J., Last K.S. & W.G. Sanderson (2016). Horse mussel reef ecosystem services: evidence for a whelk nursery habitat supporting a shellfishery. International Journal of Biodiversity Science, Ecosystem Services & Management, 12(3): 172-180.
- 199 Blanc A., Pinczon Du Sel G. & J. Daguzan (1998). Habitat and diet of early stages of *Sepia officinalis* L. (Cephalopoda) in Morbihan Bay, France. *Journal of Molluscan Studies*, 64: 263-274.
- 200 Buhl-Mortensen L., Vanreusel A., Gooday A.J., Levin L.A., Priede I.G. Buhl-Mortensen P., Gheerardyn H., King N.J. & N. Raes (2010). Biological structures as a source of habitat heterogeneity and biodiversity on the deep ocean margins. *Marine Ecology*, 31: 21-50.
- 201 Watling L., France S.C., Pante E. & A. Simpson (2011). Biology of deep-water octocorals. Advance in Marine Biology, 60: 41-122.
- 202 Baillon S., Hamel J.F., Wareham V.E. & A. Mercier (2012). Deep cold-water corals as nurseries for fish larvae. *Frontiers in Ecology and the Environment*, 10(7): 351-356.
- 203 OSPAR (2010) Background document for Coral gardens. Biodiversity Series. OSPAR Commission. 40 pp. Available from: https://www.ospar.org/documents?d=7217
- 204 Hovland M. (2008). Deep-water coral reefs: Unique Biodiversity hotspots. Praxis Publishing (Springer), Chichester, UK. 278 pp.
- 205 Costello M.J, McCrea M., Freiwald A., Lundälv T., Jonsson L., Bett B.J., van Weering T.C.E., de Haas H., Roberts J.M. & D. Allen (2005). Role of cold-water *Lophelia pertusa* coral reefs as fish habitat in the NE Atlantic. In: Cold-water Corals and Ecosystems (Freiwald A. & J.M. Roberts, eds.). Springer-Verlag, Berlin. pp 771-805.
- 206 Husebø Å., Nøttestad L., Fosså J.H., Furevik D.M. & S.B. Jørgensen (2002). Distribution and abundance of fish in deep-sea coral habitats. *Hydrobiologia*, 471: 91-99.
- 207 Klitgaard A.B. (1995). The fauna associated with outer shelf and upper slope sponges (Porifera, Demospongiae) at the Faroe Islands, northeastern Atlantic. *Sarsia*, 80(1): 1-22.
- 208 Beazley L.I., Kenchington E.L., Murillo F.J. & M. Sacau (2013). Deep-sea sponge grounds enhance diversity and abundance of epibenthic megafauna in the Northwest Atlantic. *ICES Journal of Marine Science*, 70(7): 1471-1490.

- 209 Kutti T., Fosså J.H. & O.A. Bergstad (2015). Influence of structurally complex benthic habitats on fish distribution. *Marine Ecology Progress Series*, 520: 175-190
- 210 Araújo R.M., Assis J., Aguillar R., Airoldi L., Barbara I., Bartsch I., Bekkby T., Christie H., Davoult D., Derrien-Courtel S., Fernandez C., Fredriksen S., Gevaert F., Gundersen H., Le Gal A., Lévêque L., Mieszkowska N., Norderhaug K.M., Oliveira P., Puente A., Rico J.M., Rinde E., Schubert H., Strain E.M., Valero M., Viard F., & I. Sousa-Pinto (2016). Status, trends and drivers of kelp forests in Europe: an expert assessment. *Biodiversity and Conservation*, 25: 1319-1348.
- 211 Fredriksen S. (2003). Food web studies in a Norwegian kelp forest based on stable isotope (δ 13C and δ 15N) analysis. *Marine Ecology Progress Series*, 260: 71-81.
- 212 Jørgensen N.M. & H. Christie (2003). Diurnal, horizontal and vertical dispersal of kelp-associated fauna. *Hydrobiologia*, 503: 69-76.
- 213 Norderhaug K.M., Christensen J.D., Fossa J.H., & S. Fredriksen (2005). Fish-macrofauna interactions in a kelp (Laminaria hyperborea) forest. Journal of the Marine Biological Association of the United Kingdom, 85(5): 1279-1286.
- 214 Smale D.A., Burrows M.T., Moore P., O'Connor N. & S.J. Hawkins (2013). Threats and knowledge gaps for ecosystem services provided by kelp forests: a northeast Atlantic perspective. *Ecology and Evolution*, 3: 4016-4038.
- 215 Wernberg T., Krumhansl K., Filbee-Dexter K. & M.F. Pedersen (2019). Chapter 3. Status and trends for the world's kelp forests. In: World seas: an environmental evaluation (Sheppard C., ed.). 2nd edition. Academic Press, Cambridge, USA: Academic Press. pp. 57-78.
- 216 Andersen G.S., Steen H., Christie H., Fredriksen S. & F.E. Moy (2011). Seasonal Patterns of Sporophyte Growth, Fertility, Fouling, and Mortality of *Saccharina latissima* in Skagerrak, Norway: Implications for Forest Recovery. *Journal of Marine Sciences*, 2011: 690375.
- 217 Burrows M.T., Smale D., O'Connor N., Van Rein H. & P. Moore (2014). Developing Indicators of Good Environmental Status for UK Kelp Habitats. JNCC Report No. 525. SAMS/MBA/QUB/UAber for JNCC, JNCC Peterborough.
- 218 Reise K., Jager Z., de Jong D., van Katwijk M. & A. Schanz (2005). Seagrass. In: Essink K., Dettman, C., Farke, H., Laursen, K., Lüerßen, G., Marencic, H. & W. Wiersinga (eds.). Wadden Sea Quality Status Report 2004. Wadden Sea Ecosystem No. 19. Trilateral Monitoring and Assessment Group. Common Wadden Sea Secretariat, Wilhelmshaven, Germany. pp. 201-207.
- 219 Reise K. & J. Kohlus (2008). Seagrass recovery in the Northern Wadden Sea?. Helgoland Marine Research, 62: 77-84.
- 220 Sundblad G., Bergström U., Sandström A. & P. Eklöv (2013). Nursery habitat availability limits adult stock sizes of predatory coastal fish. *ICES Journal of Marine Science*, 71(3): 672-680.
- 221 Kelly E. (ed.) (2005). The role of kelp in the marine environment. Irish Wildlife Manuals, No. 17. National Parks and Wildlife Service, Department of Environment, Heritage and Local Government, Dublin, Ireland. 123 pp.
- 222 Lilley R.J. & R.K.F. Unsworth (2014). Atlantic Cod (*Gadus morhua*) benefits from the availability of seagrass (*Zostera marina*) nursery habitat. *Global Ecology and Conservation*, 2: 367-377.
- 223 Buhl-Mortensen L., Buhl-Mortensen P., Dolan M.F.J., Dannheim J., Bellec V. & B. Holte (2012). Habitat complexity and bottom fauna composition at different scales on the continental shelf and slope of northern Norway. *Hydrobiologia*, 685: 191-219.
- 224 Aguilar R., Perry A. & J. López (2017). Conservation and Management of Vulnerable Marine Benthic Ecosystems. In: Marine Animal Forests. The Ecology of Benthic Biodiversity Hotspots. (Rossi S., Bramanti L., Gori A. & C. Orejas (eds.). Springer, Cham. pp. 1165-1207.
- 225 Geraldi N.R., Bertolini C., Emmerson M.C., Roberts D., Sigwart J.D. & N.E. O'Connor (2017). Aggregations of brittle stars can provide similar ecological roles as mussel reefs. *Marine Ecology Progress Series*, 563: 157-167.
- 226 González-Irusta J.M., Preciado I., López-López L., Punzón A., Cartes J.E. & A. Serrano (2014). Trawling disturbance on the isotopic signature of a structure-building species, the sea urchin *Gracilechinus acutus* (Lamarck, 1816). *Deep Sea Research Part II: Topical Studies in Oceanography*, 106: 216-224.
- 227 Alvarado J.J. (2008). Seasonal Occurrence and Aggregation Behavior of the Sea Urchin Astropyga pulvinata (Echinodermata: Echinoidea) in Bahia Culebra, Costa Rica. Pacific Science, 62(4): 579-592.

- 228 Murillo, F.J., Kenchington, E., Sacau, M., Piper, D.J.W., Wareham, V. & A. Muñoz (2011). New VME indicator species (excluding corals and sponges) and some potential VME elements of the NAFO Regulatory Area. NAFO SCR Doc. 11/73. 20 pp. Available from: https://www.academia.edu/19792956/New_VME_indicator_species_ excluding_corals_and_sponges_and_some_potential_VME_elements_of_the_NAFO_ Regulatory_Area
- 229 Colloca F., Garofalo G., Bitetto I., Facchini M.T., Grati F., Martiradonna A., Mastrantonio G., Nikolioudakis N., Ordinas F., Scarcella G., Tserpes G., Pilar Tugores M., Valavanis V., Carlucc R., Fiorentino F., Follesa M.C., Iglesias M., Knittweis L., Lefkaditou E., Lembo G., Manfredi C., Massuti E., Pace M.L., Papadopoulou N., Sartor P., Smith C.J. & M. Spedicato (2015). The Seascape of Demersal Fish Nursery Areas in the North Mediterranean Sea, a First Step Towards the Implementation of Spatial Planning for Trawl Fisheries. *PLoS ONE* 10, e0119590.
- 230 Henry L.A., Mayorga-Adame C.G., Fox A.D., Polton J.A., Ferris J.S., McLellan F., McCabe C., Kutti T. & J.M. Roberts (2018). Ocean sprawl facilitates dispersal and connectivity of protected species. *Scientific Reports*, 8: 11346.
- 231 Leewis, R.J. & H.W. Waardenburg (1991). Environmental impact of shipwrecks in the North Sea. I. Positive effects: Epifauna of North Sea shipwrecks. *Water Science and Technology*, 24(10): 297-298.
- 232 Lengkeek W., Coolen J.W.P., Schrieken A. & N. Schrieken (2013). Ecological relevance of shipwrecks in the North Sea. *Nederlandse Faunistische Mededelingen*, 41: 49-57.
- 233 Zhou S., Smith A.D.M., Punt A.A., Richardson A.J., Gibbs M., Fulton E.A., Pascoe S., Bulman C., Bayliss P & K. Sainsbury (2010). Ecosystem-based fisheries management requires a change to the selective fishing philosophy. *PNAS*, 107(21): 9485-9489.
- 234 Fariñas-Franco J.M., Allcock A.L. & D. Roberts (2018). Protection alone may not promote natural recovery of biogenic habitats of high biodiversity damaged by mobile fishing gears. *Marine Environmental Research*, 135:18-28.
- 235 European Commission (2013). Science for Environment Policy. Thematic Issue: Seafloor Damage. European Commission. December 2013, Issue 45. 15 pp.
- 236 Thurstan R.H., Hawkins J.P., Raby L. & C.M. Roberts (2013). Oyster (Ostrea edulis) extirpation and ecosystem transformation in the Firth of Forth, Scotland. *Journal for Nature Conservation*, 21: 253-261.
- 237 Nyqvist, A., André, C., Gullström, M., Baden, S., & P. Åberg (2009). Dynamics of seagrass meadows on the Swedish Skagerrak coast. *Ambio* 38, 85-88.

RECOVERING NORTH SEA FISH STOCKS THROUGH MARINE HABITAT PROTECTION

European Headquarters - Madrid

Email: europe@oceana.org

European Union Office - Brussels

Email: brussels@oceana.org

Baltic and North Sea Office - Copenhagen

Email: copenhagen@oceana.org

UK Office - London

Email: oceanauk@oceana.org

OCEANA